HISTORIC PRESERVATION ADVISORY BOARD MEETING AGENDACO HISTORIC PRESERVATION ADVISORY BOARD MEETI CITY HALL, 385 SOUTH GOLIAD, ROCKWALL, TEXAS OCTOBER 19, 2023 IN THE CITY COUNCIL CHAMBERS OCTOBER 19, 2023 IN THE CITY COUNCIL CHAMBERS AT 6:00 PM

CALL TO ORDER (I)

(II) **OPEN FORUM**

This is a time for anyone to address the Historic Preservation Advisory Board (HPAB) on any topic that is not already listed on the agenda for a public hearing. Per the policies of the City of Rockwall, public comments are limited to three (3) minutes out of respect for the time of other citizens. On topics raised during the OPEN FORUM, please know that the Historic Preservation Advisory Board (HPAB) is not permitted to respond to your comments during the meeting per the Texas Open Meetings Act.

(III)CONSENT AGENDA

These agenda items are administrative in nature or include cases that meet all of the technical requirements stipulated by the Unified Development Code (UDC) and Chapter 38, Subdivisions, of the Municipal Code of Ordinances, and do not involve discretionary approvals.

(1) Approval of Minutes for the September 21, 2023 Historic Preservation Advisory (HPAB) meeting.

(IV) PUBLIC HEARING ITEMS

This is a time for anyone to speak concerning their issues with a public hearing case. If you would like to speak regarding an item listed in this section, please submit a Request to Address the Historic Preservation Advisory Board (HPAB) (i.e. the yellow forms available at the podium or from staff). The Historic Preservation Advisory Board Chairman will call upon you to come forward at the proper time or will ask if anyone in the audience would like to speak. Please limit all comments to three (3) minutes out of respect for the time of other citizens.

(2) H2023-013 (BETHANY ROSS)

Hold a public hearing to discuss and consider a request by Morgan Edwards for the approval of a Certificate of Appropriateness (COA) for the replacement of windows on a Non-Contributing Property being a 1150-acre tract of land identified as a portion of Block 22 of the F & M Addition, City of Rockwall, Rockwall County, Texas, zoned Single-Family 7 (SF-7) District, situated within the Old Town Rockwall (OTR) Historic District, addressed as 203 N. Clark Street, and take any action necessary.

(3) H2023-014 (BETHANY ROSS)

Hold a public hearing to discuss and consider a request by Morgan Edwards for the approval of a Small Matching Grant for the replacement of windows on a Non-Contributing Property being a 1150-acre tract of land identified as a portion of Block 22 of the F & M Addition, City of Rockwall, Rockwall County, Texas, zoned Single-Family 7 (SF-7) District, situated within the Old Town Rockwall (OTR) Historic District, addressed as 203 N. Clark Street, and take any action necessary.

(4) H2023-015 (BETHANY ROSS)

Hold a public hearing to discuss and consider a request by Morgan Edwards for the approval of a Building Permit Fee Waiver for the replacement of windows on a Non-Contributing Property being a 1150-acre tract of land identified as a portion of Block 22 of the F & M Addition, City of Rockwall, Rockwall County, Texas, zoned Single-Family 7 (SF-7) District, situated within the Old Town Rockwall (OTR) Historic District, addressed as 203 N. Clark Street, and take any action necessary.

(5) H2023-016 (ANGELICA GUEVARA)

Hold a public hearing to discuss and consider a request by Keith Green for the approval of a Certificate of Appropriateness (COA) for a Guest Quarters/Secondary Living Unit on a High Contributing Property being a 0.22-acre tract of land identified as Block 43A of the B. F. Boydston Addition, City of Rockwall, Rockwall County, Texas, zoned Single-Family 7 (SF-7) District, situated within the Old Town Rockwall (OTR) Historic District, addressed as 605 E. Washington Street, and take any action necessary.

H2023-017 (ANGELICA GUEVARA)

Hold a public hearing to discuss and consider a request by Keith Green for the approval of a Small Matching Grant for a Guest Quarters/Secondary Living Unit on a High Contributing Property being a 0.22-acre tract of land identified as Block 43A of the B. F. Boydston Addition, City of Rockwall, Rockwall County, Texas, zoned Single-Family 7 (SF-7) District, situated within the Old Town Rockwall (OTR) Historic District, addressed as 605 E. Washington Street, and take any action necessary.

(7) H2023-018 (ANGELICA GUEVARA)

Hold a public hearing to discuss and consider a request by Keith Green for the approval of a <u>Building Permit Fee Waiver</u> for a *Guest Quarters/Secondary Living Unit* on a *High Contributing Property* being a 0.22-acre tract of land identified as Block 43A of the B. F. Boydston Addition, City of Rockwall, Rockwall County, Texas, zoned Single-Family 7 (SF-7) District, situated within the Old Town Rockwall (OTR) Historic District, addressed as 605 E. Washington Street, and take any action necessary.

(V) DISCUSSION ITEMS

These items are for discussion between staff and the Historic Preservation Advisory Board (HPAB) and relate to administrative information and/or cases that will come forward for action or public hearing at a future Historic Preservation Advisory Board meeting. Public comment on these cases can take place when these items are considered for action by the Historic Preservation Advisory Board.

(3) Update from Historic Preservation Officer (HPO) regarding historic projects. (RYAN MILLER)

(VI) ADJOURNMENT

The City of Historic Preservation Advisory Board (HPAB) reserves the right to adjourn into executive session at any time to discuss any matters listed on the agenda above, as authorized by Texas Local Government Code §55.071 (Consultation with City Attorney) or any other exception allowed under Chapter 551 of the Texas Local Government Code.

This facility is wheelchair accessible and accessible parking spaces are available. Request for accommodations or interpretive services must be made 48 hours prior to this meeting. Please contact the City Secretary's Office at (972) 772-6406 for further information.

I, Melanie Zavala, Planning and Zoning Coordinator for the City of Rockwall, Texas, do hereby certify that this Agenda was posted at City Hall, in a place readily accessible to the general public at all times, on <u>October 13, 2023</u> at 5:00 PM, and remained so posted for at least 72 continuous hours preceding the scheduled time of said meeting.

MINUTES A HISTORIC PRESERVATION ADVISORY BOARD MEETING CITY HALL, 385 SOUTH GOLIAD, ROCKWALL, TEXAS <u>SEPTEMBER 21, 2023</u> IN THE CITY COUNCIL CHAMBERS AT 6:00 PM

I.CALL TO ORDER

Board member Tiffany Miller brought the meeting to order at 6:00 PM. Board members present were Haydon Frasier, Steve Gaskin, and Allison McNeely. Staff members present were Director of Planning and Zoning Ryan Miller, Senior Planner Henry Lee, Planning Technician Angelica Guevara, and Planning Coordinator Melanie Zavala. Absent from the meeting was Planner Bethany Ross.

II.OPEN FORUM

This is a time for anyone to address the Historic Preservation Advisory Board (HPAB) on any topic that is not already listed on the agenda for a public hearing. Per the policies of the City of Rockwall, public comments are limited to three (3) minutes out of respect for the time of other citizens. On topics raised during the OPEN FORUM, please know that the Historic Preservation Advisory Board (HPAB) is not permitted to respond to your comments during the meeting per the Texas Open Meetings Act.

Board member Miller explained how the open forum is conducted and asked if anyone who wished to speak to come forward at this time; there being no one indicating such Board member Miller closed the open forum.

III.CONSENT AGENDA

These agenda items are administrative in nature or include cases that meet all of the technical requirements stipulated by the Unified Development Code (UDC) and Chapter 38, Subdivisions, of the Municipal Code of Ordinances, and do not involve discretionary approvals.

(1) Approval of Minutes for the July 20, 2023 Historic Preservation Advisory (HPAB) meeting.

Board member Frasier made a motion to approve Consent Agenda. Board member Gaskin seconded the motion which passed by a vote of 4-0.

IV. ACTION ITEMS

(2) Election of a Chairman and Vice-Chairman. Discuss and consider the election of a Chairman and Vice Chairman in accordance with Section 2-82, Officers, of Division 3, Historic Preservation Advisory Board, of Article III, Boards, Commissions, Committees, of Chapter 2, Administration, of the Municipal Code of Ordinances, and take any action necessary.

Board Member Frasier nominated Board member Tiffany Miller as Chairman. Board member Gaskin seconded the motion which passed by a vote of 4-0.

Board member Gaskin nominated Board member Haydon Frasier as Vice-Chairman. Board member McNeely seconded the motion which passed by a vote of 4-0.

V.PUBLIC HEARING ITEMS

This is a time for anyone to speak concerning their issues with a public hearing case. If you would like to speak regarding an item listed in this section, please submit a Request to Address the Historic Preservation Advisory Board (HPAB) (i.e. the yellow forms available at the podium or from staff). The Historic Preservation Advisory Board Chairman will call upon you to come forward at the proper time or will ask if anyone in the audience would like to speak. Please limit all comments to three (3) minutes out of respect for the time of other citizens.

(3) H2023-011 (HENRY LEE)

Hold a public hearing to discuss and consider a request by Annette Lall on behalf of HIS Covenant Children, Inc. for the approval of a Certificate of Appropriateness (COA) for a Landmark Property being a 0.689-acre tract of land identified as a portion of Lots A & B, Block 2, Griffith Addition, City of Rockwall, Rockwall County, Texas, zoned Downtown (DT) District, addressed as 303 E. Rusk Street, and take any action necessary.

Senior Planner Henry Lee provided a brief summary in regards to the request. In 2005 the property owner at that time requested a Certificate of Appropriateness (COA) to renovate and restore the exterior of the building by removing the stained-glass windows and replacing them with clear glass windows. Ultimately, the HPAB denied the request following this denial, the applicant appealed the HPAB decision to the City Council which was denied. The applicant then returned on December 15, 2005. They submitted a subsequent request for a scaled back restoration/ rehabilitation to the building. This was eventually approved by the HPAB but there were conditions of approval. The first one being the stained glass had to be replaced by the calendar year of 2008. The proposed glazing for the windows had to be opaque. Third being, the applicant had to return in January 2006 for the approval of the opaque glass coating. Despite this approval, the case was not brought back to the board in January 2006 and the requested improvements were not made. No additional COA was done to the property until November of 2021. This was a request to allow the replacement of the doors, repair to the existing steps and the replacement of the stained-glass windows with clear glass windows to allow the gradual repair of the stained-glass windows, no date of completion was provided. The HPAB reviewed this request at their November 18, 2021 meeting and approved a motion to table the case until the February 17, 2022. The purpose of this motion was to allow the applicant time to collect additional bids for the replacement of the stained-glass windows. Prior to the February 17, 2022 meeting the applicant submitted two (2) bids. Indicating one (1) bid was \$253,000.00 that would take place over two (2) years, and the second bid \$844,000.00 for over 6 ½ year time period. Based on these bids the applicant amended the request to not repair the stained-glass windows and replace them with clear glass windows. This

65 request was presented to the board in February 17, 2022 and the board approved a motion to allow the replacement of the doors and repair to the 66 existing steps, but denial of the request to replace the windows. The applicant did return on April 21, 2022 to allow single pane windows to be 67 installed in front of the stain-glass windows and to allow the stain -glass windows to be removed in phases for repair. The applicant indicated that 68 the stain-glass window would be replaced once repaired; however, the HPAB had concerns about how to enforce the replacement of the stained-69 glass windows. Ultimately, the HPAB approved a motion to approve the COA, with the condition of approval that the "(t)he applicant shall be 70 required to provide annual updates to the HPAB until the completion of the project. Should the applicant fail to meet the timelines established in 71 this request the board shall have the authority to direct the Building Inspections Department to issue a Stop Work Order in accordance with UDC." 72 Based on the condition of approval, the applicant was to return to the HPAB within one (1) year of approval to provide the board with an update. 73 Following the approval on April 21, 2022, staff had received correspondence from the applicant on June 1, 2022 and July 14, 2022 that provide 74 updates on the status of the single pane window installments; however, no further correspondence was received until after the one (1) year 75 deadline passed. Based on this, the applicant failed to return to the board was required by the Certificate of Appropriateness (COA). This prompted 76 staff in accordance with the condition of approval and the UDC, to provide the applicant a notice of violation for property maintenance violations 77 on April 24, 2023. Since the initial notice of violation, staff has written seven (7) citations related to property maintenance violations on the subject 78 property. This prompted the applicant to submit for a new COA case on July 28, 2023 in order to establish a new timeline. Staff should note that no 79 improvements have been made to the building to clear up the property maintenance violations since they were issued. The applicant has provided 80 four (4) separate quotes for different scopes of work that include exterior and interior work. For the purpose of HPAB only the exterior work may be 81 considered. In this case, the HPAB is considering the repair/replacement of the exterior rotted wood trim, caulk, and painting of the trim for 83 82 windows, and the instillation of new single glass panels on the exterior of 53 existing windows. The bid provided by the applicant indicates the 83 proposed work will take one (1) to two (2) weeks to complete and will cost \$29,000.00. The second part of the applicants request to move forward 84 with the stain-glass window bid from Artco, which was previously approved at the April 21, 2022 HPAB meeting. Artco would be removing the 85 stain-glass, and repair these windows over an estimated 24-month period. The estimated cost by Artco for the repair or reapplication of the 64 86 stained glass windows is \$253,00.00 It should be noted that Arctos bid indicates that the work shall be conducted in four (4) phases, where one (1) 87 side of the building will be completed before the next side is started. Include with the applicant's submittal was a new timeline that establishes the 88 phasing of the proposed Certificate of Appropriateness (COA). Based on the provided timeline, the work will take place in any following order. 89 Financing will be secured between September 1, 2023 and December 1, 2023. Immediately after financing has been secured the towers, doors and 90 steps will be repaired, along with the single pane window instillation and stain-glass window repair project. All interior work will be completed, and 91 the stain-glass windows will be re-installed upon completion. Staff should note that the bids provided by the applicant indicate the project is being 92 completed to accommodate a wedding venue. With respect to this case, the HPAB is not considering this as a part of this request. In Summary the 93 HPAB is reviewing the proposed COA for the replacement and repair of 53 windows, and repairing or replicating 72 stained-glass windows. Staff 94 should note that the following conditions of approval have been added to this case. The applicant shall be required to provide bi-annual updates to 95 the HPAB until the completion of this project. Should the applicant fail to meet the timelines established in this request the Historic Preservation 96 Officer (HPO)shall have the authority to direct the Building Inspections Department to issue a stop work order...or expire the Certificate of 97 Appropriateness if no work has commenced. A stop work order may be lifted by the Historic Preservation Officer after the applicant has provided a 98 revised timeline for this project and sufficient assurance that compliance will henceforth be adhered to. If the Historic Preservation Officer chooses 99 to expire the Certificate of Appropriateness due to failure to meet the timelines and commence work on the project, the applicant shall be notified 100 via certified mail of the expiration. A separate COA shall be required to be submitted to the HPAB for the proposed Event Hall/ Banquet Facility, 101 prior to submitting for a Specific Use Permit (SUP). Staff did mail out 53 notices to property owners and occupants within 200-feet of the subject 102 property. At that time, staff had received three (3) notices. One (1) in opposition and two (2) in favor. 103

104 Annette Lall

105 1307 Ridge Road

106 **Rockwall**, **TX 75087** 107

108 Mrs. Lall came forward and provided additional details in regards to the request.

110 Board member Gaskin asked if Mrs. Lall had the windows that were missing.

112 Reese Baez

- 113 **3023 N Stodghill Rd** 114 **Rockwall TX, 75087**
- 114 **Rock** 115

109

111

116 Mr. Baez came forward and provided additional details in regards to the request. 117

118 Chairman Miller asked why updates were not made since 2021 till this point. 119

120 Chairman Miller asked if she had received grants for this project. 121

122 Chairman Miller opened the public hearing and asked anyone who wished to speak to come forward at this time; there being no one indicating 123 such, Chairman Miller closed the public hearing and brought the item back to the Board for discussion or action. 124

125 Chairman Miller made a motion to approve H2023-011 for the Certificate of Appropriateness to allow the applicant time to get funding, but not 126 allowing any improvements to the building until she returns in six (6) months to the March, 2024 HPAB meeting. Vice-Chairman Frasier seconded 127 the motion which passed by a vote of 4-0. 128

129 (4) H2023-012 (RYAN MILLER)

Hold a public hearing to discuss and consider a request by Johnathan Brown for the approval of a <u>Certificate of Appropriateness (COA)</u> for a fence on a Non-Contributing Property being a 0.43-acre tract of land identified as a portion of Lot B, Block 3, F&M Addition, City of Rockwall, Rockwall County, Texas, zoned Single-Family 7 (SF-7) District, situated within the Old Town Rockwall (OTR) Historic District, addressed as 601 Kernodle Street, and take any action necessary.

135 Director of Planning and Zoning Ryan Miller provided a brief summary in regards to the request. The applicant is requesting a Certificate of 136 Appropriateness (COA) for a fence on a Non-Contributing property. The applicant approached staff back in 2014 and wanted to construct a Single-137 family home on the subject property. At that time, he was wanting to maintain the Historic setbacks of the area and requested a 15- foot setback 138 opposed to a 20-foot front yard setback. Ultimately, he did go to the Board of Adjustments in January of 2015 and they approved his request. After 139 this, the applicant applied to the Historic Preservation Advisory Board (HPAB) for a Certificate of Appropriateness for a single-family home and it 140 was approved back in February of 2015. The applicant then waited a bit and then returned in 2021 after we had changed the rules requiring 141 Residential Infill properties to get a Specific Use Permit (SUP). He did apply for that SUP and in December of 2021, it was approved by City Council 142 for Residential Infill in an established subdivision. Fast forward, they went into the construction process and earlier this year the applicant had 143 approached staff about constructing a 4-foot wood fence instead of the required 6-8-foot wood fence required by the code. We ultimately told the 144 applicant to go forward to the Planning and Zoning commission for a fence exception thinking that the code and ordinances stipulated that they 145 did not need to go to the HPAB for approval. Staff did take this forward in January of this year and the applicant was approved by the Planning and 146 Zoning commission for the 4-foot wood fence. More recently staff did receive a request from an adjacent property owner asking why this particular 147 case did not have to go through HPAB for a COA. Staff explained the information that was presented to the Planning and Zoning commission and 148 the concerned Homeowner did site something staff had missed which was a section in Article 11 that stipulates that "No building permit or fence 149 permit shall be issued for side improvement or other construction until a COA by the HPAB has been granted". When staff realized this, we 150 wanted to make an effort on clearing it up. Staff did consult with the City Attorney and he recommend that we bring it back to the Board. Staff 151 contacted the applicant and they submitted an application in regards top the request. What's being presented to the board is a request for a 4-foot 152 in height wood cedar fence with post. According to the HPAB guidelines a fence in the front, side or rear yard should meet all the applicable City 153 codes. Most fences require only a fence permit, however a fence requiring a building permit will also be reviewed and approved by the board. The 154 applicant stated that the reason they wanted a 4-foot wood fence is that it was more indicative of the Old Town Rockwall Historic District than the 155 typical 6-foot cedar board on board fence that the code requires. In reviewing this we don't think this has a negative impact on any of the adjacent 156 properties and furthermore we don't see how they would change the essential character of the neighborhood. Staff would also like to re-iterate that 157 the Planning and Zoning commission that deals with the height requirement did grant that. This being a COA case staff did mail out notices to 158 property owners and occupants within 200 feet of subject property. Staff did receive two notices. One was a property owner notification in favor of 159 the applicants request. Another was an email of an adjacent property owner opposed to the request. 160

161 Kristy Brown

162 601 Kermode St

163 **Rockwall, TX 75087** 164

165 Chairman Miller opened the public hearing and asked anyone who wished to speak to come forward at this time; there being no one indicating 166 such, Chairman Miller closed the public hearing and brought the item back to the Board for discussion or action. 167

168 Board member Frasier made a motion to approve H2023-012. Board member McNeely seconded the motion which passed by a vote of 4-0. 169

170 VI.DISCUSSION ITEMS

172 These items are for discussion between staff and the Historic Preservation Advisory Board (HPAB) and relate to administrative information and/or cases that 173 will come forward for action or public hearing at a future Historic Preservation Advisory Board meeting. Public comment on these cases can take place when 174 these items are considered for action by the Historic Preservation Advisory Board.

176 (3) Update from Historic Preservation Officer (HPO) regarding historic projects. (RYAN MILLER)

178 Planning and Zoning Director Ryan Miller indicated that there are currently no ongoing historic projects. 179

180 VII.ADJOURNMENT

182 Chairman Miller adjourned the meeting at 6:51 PM. 183

TIFFANY MILLER, CHAIRMAN

184 PASSED AND APPROVED BY THE HISTORICAL PRESERVATION ADVISORY BOARD OF THE CITY OF ROCKWALL, TEXAS, THIS THE____DAY 185 OF_____2023.

186 187

171

175

177

181

188

189 190

191 192

193

ATTEST: MELANIE ZAVALA, PLANNING COORDINATOR

194 195



CITY OF ROCKWALL

HISTORIC PRESERVATION ADVISORY BOARD CASE MEMO

PLANNING AND ZONING DEPARTMENT 385 S. GOLIAD STREET • ROCKWALL, TX 75087 PHONE: (972) 771-7745 • EMAIL: PLANNING@ROCKWALL.COM

TO:	Historic Preservation Advisory Board
DATE:	October 19, 2023
APPLICANT:	Morgan Edwards
CASE NUMBER:	H2023-013; Certificate of Appropriateness (COA) for 203 N Clark

SUMMARY

Hold a public hearing to discuss and consider a request by Morgan Edwards for the approval of a <u>Certificate of Appropriateness</u> <u>(COA)</u> for the replacement of windows on a *Non-Contributing Property* being a 0.1150-acre tract of land identified as a portion of Block 22 of the F & M Addition, City of Rockwall, Rockwall County, Texas, zoned Single-Family 7 (SF-7) District, situated within the Old Town Rockwall (OTR) Historic District, addressed as 203 N. Clark Street, and take any action necessary.

BACKGROUND

The subject property was annexed prior to 1934 based on the April 1934 Sanborn Maps. According to the Rockwall Central Appraisal District (RCAD), existing on the subject property is a 1,219 SF single-family home that was constructed in 1990. In addition, a 493 SF accessory structure was constructed on the subject property in 2020. According to the 2017 Historic Resource Survey, the subject property is classified as a Non-Contributing Property. The home situated on the subject property is one (1) story and according to the 2017 Historic Property Survey it was constructed in a Minimal Traditional Style. According to the City's historic zoning maps, the subject property was zoned Single-Family 3 (SF-3) District as of January 3, 1972. This designation changed between January 4, 1972 and May 15, 1983 to a Single-Family 7 (SF-7) District based on the May 16, 1983 zoning map. The property has remained zoned Single Family (SF-7) District since this change.

<u>PURPOSE</u>

The applicant is requesting approval of a <u>Certificate of Appropriateness (COA)</u> for the purpose of permitting the replacement of all the windows in the single-family home.

ADJACENT LAND USES AND ACCESS

The subject property is located at 203 N. Clark Street. The land uses adjacent to the subject property are as follows:

- North: Directly north of the subject property is a 0.3230-acre parcel of land (*i.e. 205 N. Clark Street*), zoned Single-Family 7 (SF-7) District, and identified as a *Medium Contributing Property*. Beyond this is a 0.6890-acre parcel of land (*i.e. 303 N. Clark Street*), zoned Single-Family 7 (SF-7) District, and identified as a *Medium Contributing Property*. Beyond this is a 0.907-acre parcel of land (*i.e. 602 Williams Street*), zoned Single-Family 7 (SF-7) District, and identified as a *Medium Contributing Property*. Beyond this is a 1.907-acre parcel of land (*i.e. 602 Williams Street*), zoned Single-Family 7 (SF-7) District, and identified as a *Minor Collector* on the City's Master Thoroughfare Plan contained in the OURHometown Vision 2040 Comprehensive Plan.
- South: Directly south of the subject property is a 0.0950-acre parcel of land (*i.e. 201 N. Clark Street*), zoned Single-Family 7 (SF-7) District, and identified as a *Medium Contributing Property*. Beyond this is E Kaufman Street, which is identified as a *R2 (i.e. residential, two [2] lane, undivided roadway*) on the City's Master Thoroughfare Plan contained in the OURHometown Vision 2040 Comprehensive Plan. South of this roadway is a vacant one (1) acre parcel of land (*i.e. 612 Kaufman Street*), zoned Single-Family 7 (SF-7) District, and identified as a *Non-Contributing Property*. Beyond this is a 0.50-acre parcel of land (*i.e. 611 E Rusk Street*), zoned Single-Family 7 (SF-7) District, and identified as a *AdD (i.e.* and identified as a *Low Contributing Property*. Beyond this is E. Rusk Street, which is identified as a A4D (*i.e.*

Arterial, four [4] lane, divided roadway) on the City's Master Thoroughfare Plan contained in the OURHometown Vision 2040 Comprehensive Plan.

- *East*: Directly east of the subject property is a 1.084-acre parcel of land (*i.e. 202 N. Clark Street*), zoned Single-Family 7 (SF-7) District, and classified as a *High Contributing Property*. Beyond this is the boundary of the Old Town Rockwall (OTR) Historic District.
- <u>West</u>: Directly west of the subject property is a vacant 0.2310-acre parcel of land (*i.e.* 605 E. Kaufman Street), zoned Single-Family 7 (SF-7) District, and classified as a Non-Contributing Property. Beyond this are six (6) parcels of land (*i.e.* 605, 601, 505, 503, 501, and 405 E Kaufman Street), zoned Single-Family 7 (SF-7) District, and classified as Non-Contributing Properties. West of these properties are a 0.2850-acre parcel of land (*i.e.* 403 E Kaufman Street), zoned Single-Family 7 (SF-7) District, and classified as a Medium Contributing Property. Beyond this is boundary of the Old Town Rockwall (OTR) Historic District.

CHARACTERISTICS OF THE PROJECT

The applicant is proposing to replace all the windows on the single-family home.

CONFORMANCE TO THE HISTORIC DISTRICT GUIDELINES & CITY'S CODES

According to Subsection 06.03(F), Certificate of Appropriateness (COA) for Alteration or New Construction, of Article 05, District Development Standards, of the Unified Development Code (UDC), "(t)he provisions of this ordinance [Historic Overlay (HOV) District] shall apply only to those properties ... which meet the following criteria: [1] either be a designed historical landmark or be wholly or partially located within a designated historic district, and [2] either be a contributing property as defined by *Subsection B* or be located within 200-feet of a contributing property." In this case, the subject property meets all of the criteria for a property that would require a Certificate of Appropriateness (COA). Specifically, it is situated wholly within the Old Town Rockwall (OTR) Historic District, and is within 200-feet of several contributing properties. Furthermore, according to Subsection 06.01, *Certificate of Appropriateness (COA)*, of Article 11, *Development Applications and Review Procedures*, of the Unified Development Code (UDC), "(a)ny person carrying out any work that requires a building permit for exterior alteration, restoration, reconstruction, new construction, moving or demolition of a property within a historic district that is visible must first obtain a Certificate of Appropriateness (COA) from the Historic Preservation Advisory Board (HPAB) as provided for in Subsection 06.02, *Historic Overlay District*, of Article 05, *District Development Standards*." In this case, replacement of the windows requires a building permit and therefore the applicant is required to obtain a Certificate of Appropriateness (COA).

According to Subsection 07(C)(7), of Appendix D, *Historic Preservation Guidelines*, of the Unified Development Code (UDC), "(t)he overall relationship of the size, width, height and number of doors and windows on the exterior building facades should be typical of the style and period of the structure. These elements should be proportionally balanced, sized and located in a manner typical of the style and period of the structure and compatible with neighboring historic buildings or structures." In this case, the applicant's home was built in 1990 and the proposed window replacement will greatly increase the energy efficiency as well as the aesthetics of the single-family home.

According to Subsection 06.03(G)(5), *Standards of Approval*, of Article 05, *District Development Standards*, of the Unified Development Code (UDC), "the Historic Preservation Advisory Board (HPAB) must approve the application for a Certificate of Appropriateness if it determines that ... the application will not adversely affect the character of the site; and the proposed work is consistent with the regulations contained in this section and proposed preservation criteria ..." In this case, the applicant's request does not have an adverse effect on any of the adjacent properties; however, the approval of a Certificate of Appropriateness (COA) is a discretionary decision for the Historic Preservation Advisory Board (HPAB).

NOTIFICATIONS

On October 6, 2023, staff notified 23 property owners and occupants within 200-feet of the subject property. At the time this report was written, staff had not received any notices regarding the applicant's request.

CONDITIONS OF APPROVAL

If the Historic Preservation Advisory Board (HPAB) chooses to approve the request for a <u>Certificate of Appropriateness (COA)</u>, staff would propose the following conditions of approval:

(1) Any construction resulting from the approval of this request shall conform to the requirements set forth by the Unified Development Code (UDC), the International Building Code (IBC), the Rockwall Municipal Code of Ordinances, city adopted engineering and fire codes and with all other applicable regulatory requirements administered and/or enforced by the state and federal government.

	HISTORIC PRESERV BOARD APPLICATIO City of Rockwall Planning and Zoning Departmen 385 S. Goliad Street Rockwall, Texas 75087	DN	STAFF USE ONLY CASE NUMBER: NOTE: THE APPLICATION IS NOT CONSIDERED ACCEPTED BY THE CITY UNTIL THE PLANNING DIRECTOR HAS SIGNED BELOW. DIRECTOR OF PLANNING: DATE RECEIVED: RECEIVED BY:
D LOCAL LANDMAF DUILDING PERMI SMALL MATCHIN SPECIAL DISTRICTS AOLD TOWN ROCH PLANNED DEVEL	(WALL HISTORIC (OTR) DISTRICT DPMENT DISTRICT 50 (PD-50) DENTIAL NEIGHBORHOOD OVERLAY (SRO) DIST	LANDMARKE	BUTING PROPERTY NTRIBUTING PROPERTY BUTING PROPERTY BUTING PROPERTY USE OF THE SUBJECT PROPERTY:
	ORMATION [PLEASE PRINT]		
ADDRESS		57	
SUBDIVISION			LOT BLOCK
CHECK THIS BO OWNER(S) NAME ADDRESS PHONE E-MAIL	E PROPERTY THE PRIMARY CONTACT? A YE X IF OWNER AND APPLICANT ARE THE SA MOVGAN LAWAVAL 203 N. CLAYK St 203 N. CLAYK St 203 N. CLAYK ST 203 N. CLAYK ST 203 N. CLAYK 203 N. CL	ME. OTHER, SPECIF APPLICANT(S) NAM ADDRES PHON HOD.COM E-MAN	E E
	RK/REASON FOR EVALUATION F	REQUEST [PLEASE PRINT]	
PROJECT DESCRIPTION FOR LOCAL LANDMAR SIGNIFICANCE, PRESE PROPERTY ARE SUBM	RELOCATIONS CONSTRUCTION/DEMOLITION OF THE PROJEC ON. IN THE SPACE PROVIDED BELOW OR ON A RK EVALUATION & DESIGNATION REQUESTS IN	T (IF APPLICABLE): \$55 SEPARATE SHEET OF PAPER, DESCH	ADDITION DEMOLITION ADDITION DEMOLITION ADDITION VE PLACEMENT DO. 00 NOT THE WORK THAT WILL BE PERFORMED ON SITE. NON YOU MAY HAVE CONCERNING THE PROPERTY, HISTORY, THAT PHOTOGRAPHS OF THE INTERIOR AND EXTERIOR OF THE NOT THE INTERIOR AND EXTERIOR OF THE

A GKNOWLEDGE I HAT I HAVE READ THIS APPLICATION AND THAT ALL INFORMATION CONTAINED HEREIN IS TRUE AND CORRECT TO THE BEST OF MY KNOWLEDGE. FURTHERMORE, I UNDERSTAND THAT IT IS NECESSARY FOR ME OR A REPRESENTATIVE TO BE PRESENT AT A PUBLIC HEARING FOR THIS CASE TO BE APPROVED.

OWNER'S SIGNATURE	Yan and Applicant's signature	Mergarden
HISTORIC PRESERVATION ADVISORY	OAPD ADDUCATION - FUTY OF ROSENHALL - ARE SELEN -	

HISTORIC PRESERVATION ADVISORY BOARD APPLICATION . CITY OF ROCKWALL . 385 SOUTH GOLIAD STREET . ROCKWALL, TX 75087 . [P] (972) 771-7745





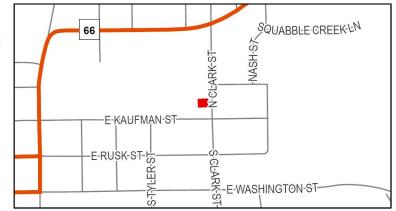
City of Rockwall Planning & Zoning Department 385 S. Goliad Street Rockwall, Texas 75087 (P): (972) 771-7745 (W): www.rockwall.com

The City of Rockwall GIS maps are continually under development and therefore subject to change without notice. While we endeavor to provide timely and accurate information, we make no guarantees. The City of Rockwall makes no warranty, express or implied, including warranties of merchantability and fitness for a particular purpose. Use of the information is the sole responsibility of the user.



City of Rockwall Planning & Zoning Department 385 S. Goliad Street The City of Rockwall GIS maps are continually under development and therefore subject to change without notice. While we endeavor to provide timely and accurate information, we make no guarantees. The City of Rockwall makes no warranty, express or implied, including warranties of Rockwall, Texas 75087 (P): (972) 771-7745 merchantability and fitness for a particular purpose. Use of the information (W): www.rockwall.com is the sole responsibility of the user. Feet 40 160 320 0 80 240 NASH ST E INTERURBAN ST N CLARK ST E KAUFMAN ST YLER ST Legend Subject Property 200' Buffer E RUSK ST Notified Properties

Case Number:H2023-013Case Name:Certificate of Appropriateness for a
Non-Contributing PropertyCase Type:HistoricZoning:Single-Family 7 (SF-7) District
203 N. Clark Street



Date Saved: 10/3/2023 For Questions on this Case Call: (972) 771-7746

RESIDENT 904 CAMPTON CT ROCKWALL, TX 75032

ROCKWALL COMMUNITY PLAYHOUSE 609 E RUSK ST ROCKWALL, TX 75087

JOHNSON REVOCABLE LIVING TRUST 303 N CLARK ST ROCKWALL, TX 75087

> RAGSDALE DONALD KIRK **706 INTERURBAN ST** ROCKWALL, TX 75087

GATES ROBERT V & CHRISTI C 104 S CLARK ST ROCKWALL, TX 75087

> HARPER I YDIA 601 E KAUFMAN ST ROCKWALL, TX 75087

RESIDENT 202 N CLARK ST ROCKWALL, TX 75087

RESIDENT 1200 CLEVELAND STREET APT 327 DENTON, TX 76201

RICHARD HARRIS AND JUDY HARRIS FAMILY TRUST 201 N CLARK ST ROCKWALL, TX 75087

> DRAPER MIA 203 N CLARK ST ROCKWALL, TX 75087

RAGSDALE DONALD K & FRANCES 202 N CLARK ST ROCKWALL, TX 75087

> HARPER VICKI DAWSON 605 E KAUFMAN ROCKWALL, TX 75087

HARPER VICKI DAWSON 605 E KAUFMAN ROCKWALL, TX 75087

RESIDENT 605 E KAUFMAN ST ROCKWALL, TX 75087

RESIDENT 811 S MAGNOLIA ST ROCKPORT, TX 78382

CLARK JENNIFER A 610 E KAUFMAN ROCKWALL, TX 75087

CAWTHON RICK AND PAULETTE DENISE 205 N CLARK ST ROCKWALL, TX 75087

MCDONALD ROBERT G & MICHELLE A 206 N CLARK ST ROCKWALL, TX 75087

> SOLID ROCK HOLDINGS LLC **702 E INTERURBAN ST** ROCKWALL, TX 75087

FRASIER MICHAEL H AND HEATHER C **510 WILLIAMS** ROCKWALL, TX 75087

> RESIDENT **210 GLENN AVENUE** ROCKWALL, TX 75087

RESIDENT **510 WILLIAMS** ROCKWALL, TX 75087

BRYANT RANDALL E 304 N CLARK ST ROCKWALL, TX 75087

PUBLIC NOTICE

Property Owner and/or Resident of the City of Rockwall:

You are hereby notified that the Historic Preservation Advisory Board will consider the following application:

Case No. H2023-013: Certificate of Appropriateness for 203 N. Clark Street

Hold a public hearing to discuss and consider a request by Morgan Edwards for the approval of a <u>Certificate of Appropriateness (COA)</u> for the replacement of windows on a Non-Contributing Property being a 0.1150-acre tract of land identified as a portion of Block 22 of the F & M Addition, City of Rockwall, Rockwall County, Texas, zoned Single-Family 7 (SF-7) District, situated within the Old Town Rockwall (OTR) Historic District, addressed as 203 N. Clark Street, and take any action necessary.

For the purpose of considering the effects of such a request, the Historic Preservation Advisory Board will hold a public hearing on <u>Thursday, October 19, 2023 at</u> 6:00 PM. This hearing will be held in the City Council Chambers at City Hall, 385 S. Goliad Street.

As an interested property owner, you are invited to attend these meetings. If you prefer to express your thoughts in writing please return the form to:

Bethany Ross Rockwall Planning and Zoning Dept. 385 S. Goliad Street Rockwall, TX 75087

You may also email your comments to the Planning Department at planning@rockwall.com. If you choose to email the Planning Department please include your name and address for identification purposes.

Your comments must be received by <u>Thursday, October 19, 2023 at 4:00 PM</u> to ensure they are included in the information provided to the Historic Preservation Advisory Board.

Sincerely,

Ryan Miller, AICP Director of Planning & Zoning

- · - PLEASE RETURN THE BELOW FORM - · - · - ·

Case No. H2023-013: Certificate of Appropriateness for 203 N. Clark Street Please place a check mark on the appropriate line below:

I am in favor of the request for the reasons listed below.

I am opposed to the request for the reasons listed below.

Name:

Address:

Tex. Loc. Gov. Code, Sec. 211.006 (d) If a proposed change to a regulation or boundary is protested in accordance with this subsection, the proposed change must receive, in order to take effect, the affirmative vote of at least three-fourths of all members of the governing body. The protest must be written and signed by the owners of at least 20 percent of either: (1) the area of the lots or land covered by the proposed change; or (2) the area of the lots or land immediately adjoining the area covered by the proposed change and extending 200 feet from that area.

PLEASE SEE LOCATION MAP OF SUBJECT PROPERTY ON THE BACK OF THIS NOTICE

Morgan Edwards 203 N. Clark Street Rockwall, TX 75087

September 7, 2023

Historic Preservation Board Advisory Committee City of Rockwall – Planning and Zoning Department 385 S. Goliad Street Rockwall, TX 75087

To Whom it May Concern:

I recently purchased 203 N. Clark, a wonderful home located within the Old Town Rockwall Historic District. I am preparing to add new windows, which will total \$5,500. To help offset this expense, I am applying for the Building Permit Waiver & Reduction Program and I am applying for the Small Matching Grant Program. Installing new windows will not only help me conserve energy, but it will also enhance the look of my home.

Your approval of a reduced building permit and a small grant is recommended as I upgrade my home. I am proud to live in the Historic Downtown Rockwall Area and want to improve the property in a manner that will add value to the home and neighborhood. Do not hesitate to contact me at 972-310-8885 or <u>mbedwards13@yahoo.com</u> with any questions. Thank you for your time and consideration.

Sincerely,

morgan edwards

Morgan B. Edwards

	ACRI Winde	ows							
Date of Bid	TERMS OF SALE	REFERENCE		CURRENCY					
Monday, August 28, 2023	Cash, check or finance			US DOLLAR					
Customer Morgan Edwards 203 North Clark Street Rockwall, TX 75087 214-763-2737 - Mom : 972-310-8885 <u>bsmsedwards@sbcglobal.net</u> COUNTRY OF MANUFACTURE UNITED STATES Sales Person Tony Acri FULL DESCRIPTION OF GOODS		4800 Edgev Rowlett, TX 214-242-23 214-550-04 Custom Me To be insta	ACRI WINDOWS 4800 Edgewater Dr. Rowlett, TX 75088 214-242-2325 Fax 214-550-0419 Phone Custom Measure/bu To be installed at cus		Tony Acri 214-853-3799 - Cell				
Millennium Door Products (979	(-98% aparmy officiant)	(11)							
Custom build and install (9) Millenniu			9	\$	589.00	\$	5,301.00		
half screen where opens. (Window fra									
Exterier and white interior)									
Change window style in (5) openings:	Remove (1) 35x68 single hung								
window and replace with (1) 35x68 pi	cture window.								
Remove (1) 33x37 single hung windov	v and replace with a 33x37								
picture window in the kitchen. Remo	ve a 46x65 single hung and			<u> </u>					
relace with a 46x65 picture window.	Remove a 46x61 single hung								
and replace with a 46x61 picture wind	ow. Remove a 31x34 single hung								
and replace with a 30x34 picture wind	dow.								
Include obscurred rain glass in 30x34 l	oath window.					\$	100.00		
Price includes all labor, materials & ta	xes.								
Clean jobsite and haul away all debris.									
Note: 1) Customer to agree to allow	Acri representitive to set-up small dis	olay in yard at inst	allation and	d leave	e sign in				
yard for (2) months for purposes of m	arketing our work to the neighborhoo	d.		-					
SUB-TOTAL	_		9			\$	5,401.00		
LIFETIME/TRANSFERABLE WARRANTY	Estimated Time Line	,			Tax and Fees		445.00		
	4-6 week Build Time (Mayb	e sooner)			Sub-Total	Å	5,846.00		
=DocuSioned hv:	1-2 day Installation		Cash(3) and Pre	v Cust (3)discount		346.00		
Monon St			т0		unt of Agreement	Ş	5,500.00		
-36AF04FFF315491	X		Dalara		posit collected	ې S	1,000.00		
			Dalarice	ULLC	ompletion	Ş	4,500.00		





















CITY OF ROCKWALL

HISTORIC PRESERVATION ADVISORY BOARD CASE MEMO

PLANNING AND ZONING DEPARTMENT 385 S. GOLIAD STREET • ROCKWALL, TX 75087 PHONE: (972) 771-7745 • EMAIL: PLANNING@ROCKWALL.COM

TO:	Historic Preservation Advisory Board
DATE:	October 19, 2023
APPLICANT:	Morgan Edwards
CASE NUMBER:	H2023-014; Small Matching Grant for 203 N. Clark Street

On September 12, 2023, staff received applications for a Certificate of Appropriateness (COA) [*H2023-013*], a Building Permit Fee Waiver [*H2023-015*], and a Small Matching Grant [*H2023-014*] from the property owner -- *Morgan Edwards* -- for the purpose of facilitating the replacement of all the windows on the single-family home. The subject property is located at 203 N. Clark Street and is designated as a *Non-Contributing Property*. According to Section 08, *Small Matching Grants*, of Article 11, *Development Applications and Review Procedures*, of the Unified Development Code (UDC), residential properties located within the Old Town Rockwall (OTR) Historic District or the Southside Residential Neighborhood Overlay (SRO) District that are *Non-Contributing* shall be eligible for a total grant amount up to \$500.00. In this case, the subject property is located within the Old Town Rockwall (OTR) District and is classified as a *Non-Contributing Property*. The project includes improvements that will be visible from the street (*i.e. replacing all the windows in the home*) and based on the applicant's scope of work, the property is eligible for a Small Matching Grant of up to \$500.00; however, approval of this request is discretionary decision for the Historic Preservation Advisory Board (HPAB). As of October 1, 2023, the Historic Preservation Advisory Board (HPAB) has not approved any Small Matching Grants for FY2024. Should this request be approved, the *Small Matching Grants Fund* would be reduced to \$4,500.00.

	BOARD City of Roc	nd Zoning Department Id Street		DVISORY	<u>NOTE:</u> THE APP CITY UNTIL THE DIRECTOR	CASE NUMBER: LICATION IS NOT C	ONSIDERED ACCEPTED BY THE FOR HAS SIGNED BELOW.
APPLICATION: CERTIFICATE OF A LOCAL LANDMARI BUILDING PERMIT SMALL MATCHING SPECIAL DISTRICTS (2) COLD TOWN ROCK PLANNED DEVELO SOUTHSIDE RESID DOWNTOWN (DT)	K EVALUATION & D WAIVER & REDUC S GRANT APPLICATI SELECT APPLICABLE]: WALL HISTORIC (OT PMENT DISTRICT 5 ENTIAL NEIGHBORH	ESIGNATION TION PROGRAM ON 'R) DISTRICT			BUTING PROPERT TRIBUTING PROP UTING PROPERT BUTING PROPERT USE OF THE SUBJ	Y ERTY Y	
PROPERTY INFO							
ADDRESS	203 V	1. Chrk St.					
SUBDIVISION					LOT		BLOCK
		INFORMATION IPLEASE P			-		Re Required] Non-profit 🔲 Resident
× /				OTHER, SPECIFY			
				PPLICANT(S) NAM			
	202 10	Clark St	~	ADDRES			
ADDITEOU	VACKANA	1 edwards Clark St. 11, TX 75087		ABBRE0			
PHONE	977-31	0-8885		PHON	E		
E-MAIL	mbean	ards is Cyahi	DD.COV	1/] E-MAI	L		
		OR EVALUATION REQ					
				-			
CONSTRUCTION TYPE	: [CHECK ONE]:	EXTERIOR ALTERATION RELOCATIONS	Хотн	CONSTRUCTION ER, SPECIFY: W	INDOW 1	(PID)aces	MONT
ESTIMATED COST OF	CONSTRUCTION/DE	MOLITION OF THE PROJECT (IF A	77N APPLICABLE	: \$55	00.00	C P IDICO	
FOR LOCAL LANDMAR	RK EVALUATION & L ENT CONDITIONS, S	PROVIDED BELOW OR ON A SEPA DESIGNATION REQUESTS INDICA TATUS, CURRENT OR PAST USE(PPLICATION.	TE ANY AD	ET OF PAPER, DÉSCE DITIONAL INFORMAT	RIBE IN DETAIL TH	AVE CONCERNIN	IG THE PROPERTY, HISTORY,
veplace	all wi	ndows					
I ACKNOWLEDGE T	HAT I HAVE REA	EMENT [ORIGINAL SIGNATUR] D THIS APPLICATION AND TH I UNDERSTAND THAT IT IS N	AT ALL IN	FORMATION CONT	ained Herein Epresentativ	IS TRUE AND E TO BE PRES	CORRECT TO THE BEST OF SENT AT A PUBLIC HEARING

OWNER'S SIGNATURE	Morgan award applicant's SIGNATURE	Morgan elward

HISTORIC PRESERVATION ADVISORY BOARD APPLICATION + CITY OF ROCKWALL + 385 SOUTH GOLIAD STREET + ROCKWAL, TX 75087 + [P] (972) 773-7745





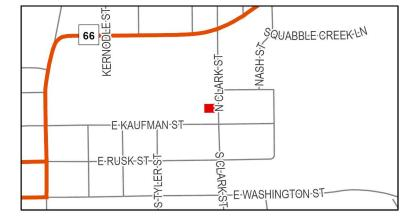
City of Rockwall Planning & Zoning Department 385 S. Goliad Street Rockwall, Texas 75087 (P): (972) 771-7745 (W): www.rockwall.com

The City of Rockwall GIS maps are continually under development and therefore subject to change without notice. While we endeavor to provide timely and accurate information, we make no guarantees. The City of Rockwall makes no warranty, express or implied, including warranties of merchantability and fitness for a particular purpose. Use of the information is the sole responsibility of the user.



City of Rockwall Planning & Zoning Department 385 S. Goliad Street The City of Rockwall GIS maps are continually under development and therefore subject to change without notice. While we endeavor to provide timely and accurate information, we make no guarantees. The City of Rockwall makes no warranty, express or implied, including warranties of Rockwall, Texas 75087 merchantability and fitness for a particular purpose. Use of the information (P): (972) 771-7745 (W): www.rockwall.com is the sole responsibility of the user. Feet 0 40 80 160 240 320 NASH ST E INTERURBAN ST N CLARK ST E KAUFMAN ST RST Legend Subject Property 200' Buffer Notified Properties ERUSKST

Case Number:H2023-014Case Name:Small Matching Grant for
Non-Contributing PropertyCase Type:HistoricZoning:Single-Family 7 (SF-7) DistrictCase Address:203 N. Clark Street



Date Saved: 10/3/2023 For Questions on this Case Call: (972) 771-7746 RESIDENT 904 CAMPTON CT ROCKWALL, TX 75032

ROCKWALL COMMUNITY PLAYHOUSE 609 E RUSK ST ROCKWALL, TX 75087

JOHNSON REVOCABLE LIVING TRUST 303 N CLARK ST ROCKWALL, TX 75087

> RAGSDALE DONALD KIRK 706 INTERURBAN ST ROCKWALL, TX 75087

GATES ROBERT V & CHRISTI C 104 S CLARK ST ROCKWALL, TX 75087

> HARPER LYDIA 601 E KAUFMAN ST ROCKWALL, TX 75087

RESIDENT 202 N CLARK ST ROCKWALL, TX 75087

RESIDENT 1200 CLEVELAND STREET APT 327 DENTON, TX 76201 RICHARD HARRIS AND JUDY HARRIS FAMILY TRUST 201 N CLARK ST ROCKWALL, TX 75087

> DRAPER MIA 203 N CLARK ST ROCKWALL, TX 75087

RAGSDALE DONALD K & FRANCES 202 N CLARK ST ROCKWALL, TX 75087

> HARPER VICKI DAWSON 605 E KAUFMAN ROCKWALL, TX 75087

HARPER VICKI DAWSON 605 E KAUFMAN ROCKWALL, TX 75087

RESIDENT 605 E KAUFMAN ST ROCKWALL, TX 75087

RESIDENT 811 S MAGNOLIA ST ROCKPORT, TX 78382 CLARK JENNIFER A 610 E KAUFMAN ROCKWALL, TX 75087

CAWTHON RICK AND PAULETTE DENISE 205 N CLARK ST ROCKWALL, TX 75087

MCDONALD ROBERT G & MICHELLE A 206 N CLARK ST ROCKWALL, TX 75087

> SOLID ROCK HOLDINGS LLC 702 E INTERURBAN ST ROCKWALL, TX 75087

FRASIER MICHAEL H AND HEATHER C 510 WILLIAMS ROCKWALL, TX 75087

> RESIDENT 210 GLENN AVENUE ROCKWALL, TX 75087

RESIDENT 510 WILLIAMS ROCKWALL, TX 75087

BRYANT RANDALL E 304 N CLARK ST ROCKWALL, TX 75087

PUBLIC NOTICE

Property Owner and/or Resident of the City of Rockwall:

You are hereby notified that the Historic Preservation Advisory Board will consider the following application:

Case No. H2023-014: Small Matching Grant for 203 N. Clark Street

Hold a public hearing to discuss and consider a request by Morgan Edwards for the approval of a <u>Small Matching Grant</u> for the replacement of windows on a Non-Contributing Property being a 0.1150-acre tract of land identified as a portion of Block 22 of the F & M Addition, City of Rockwall, Rockwall County, Texas, zoned Single-Family 7 (SF-7) District, situated within the Old Town Rockwall (OTR) Historic District, addressed as 203 N. Clark Street, and take any action necessary.

For the purpose of considering the effects of such a request, the Historic Preservation Advisory Board will hold a public hearing on <u>Thursday, October 19, 2023</u> <u>at 6:00 PM</u>. This hearing will be held in the City Council Chambers at City Hall, 385 S. Goliad Street.

As an interested property owner, you are invited to attend these meetings. If you prefer to express your thoughts in writing please return the form to:

Bethany Ross Rockwall Planning and Zoning Dept. 385 S. Goliad Street Rockwall, TX 75087

You may also email your comments to the Planning Department at planning@rockwall.com. If you choose to email the Planning Department please include your name and address for identification purposes.

Your comments must be received by <u>Thursday, October 19, 2023 at 4:00 PM</u> to ensure they are included in the information provided to the Historic Preservation Advisory Board.

Sincerely,

Ryan Miller, AICP Director of Planning & Zoning

- · - PLEASE RETURN THE BELOW FORM - · -

Case No. H2023-014: Small Matching Grant for 203 N. Clark Street Please place a check mark on the appropriate line below:

I am in favor of the request for the reasons listed below.

I am opposed to the request for the reasons listed below.

Name:	
Address:	

Tex. Loc. Gov. Code, Sec. 211.006 (d) If a proposed change to a regulation or boundary is protested in accordance with this subsection, the proposed change must receive, in order to take effect, the affirmative vote of at least three-fourths of all members of the governing body. The protest must be written and signed by the owners of at least 20 percent of either: (1) the area of the lots or land covered by the proposed change; or (2) the area of the lots or land immediately adjoining the area covered by the proposed change; or (2) the area of the lots or land immediately adjoining the area covered by the proposed change and extending 200 feet from that area.

PLEASE SEE LOCATION MAP OF SUBJECT PROPERTY ON THE BACK OF THIS NOTICE

Morgan Edwards 203 N. Clark Street Rockwall, TX 75087

September 7, 2023

Historic Preservation Board Advisory Committee City of Rockwall – Planning and Zoning Department 385 S. Goliad Street Rockwall, TX 75087

To Whom it May Concern:

I recently purchased 203 N. Clark, a wonderful home located within the Old Town Rockwall Historic District. I am preparing to add new windows, which will total \$5,500. To help offset this expense, I am applying for the Building Permit Waiver & Reduction Program and I am applying for the Small Matching Grant Program. Installing new windows will not only help me conserve energy, but it will also enhance the look of my home.

Your approval of a reduced building permit and a small grant is recommended as I upgrade my home. I am proud to live in the Historic Downtown Rockwall Area and want to improve the property in a manner that will add value to the home and neighborhood. Do not hesitate to contact me at 972-310-8885 or <u>mbedwards13@yahoo.com</u> with any questions. Thank you for your time and consideration.

Sincerely,

morgan edwards

Morgan B. Edwards

	ACRI Winde	ows							
Date of Bid	TERMS OF SALE	REFERENCE		CURRENCY					
Monday, August 28, 2023	Cash, check or finance			US DOLLAR					
Customer Morgan Edwards 203 North Clark Street Rockwall, TX 75087 214-763-2737 - Mom : 972-310-8885 <u>bsmsedwards@sbcglobal.net</u> COUNTRY OF MANUFACTURE UNITED STATES Sales Person Tony Acri FULL DESCRIPTION OF GOODS		4800 Edgev Rowlett, TX 214-242-23 214-550-04 Custom Me To be insta	ACRI WINDOWS 4800 Edgewater Dr. Rowlett, TX 75088 214-242-2325 Fax 214-550-0419 Phone Custom Measure/bu To be installed at cus		Tony Acri 214-853-3799 - Cell				
Millennium Door Products (979	(-98% aparmy officiant)	(11)							
Custom build and install (9) Millenniu			9	\$	589.00	\$	5,301.00		
half screen where opens. (Window fra									
Exterier and white interior)									
Change window style in (5) openings:	Remove (1) 35x68 single hung								
window and replace with (1) 35x68 pi	cture window.								
Remove (1) 33x37 single hung windov	v and replace with a 33x37								
picture window in the kitchen. Remo	ve a 46x65 single hung and			-					
relace with a 46x65 picture window.	Remove a 46x61 single hung								
and replace with a 46x61 picture wind	ow. Remove a 31x34 single hung								
and replace with a 30x34 picture wind	dow.								
Include obscurred rain glass in 30x34 l	oath window.					\$	100.00		
Price includes all labor, materials & ta	xes.								
Clean jobsite and haul away all debris.									
Note: 1) Customer to agree to allow	Acri representitive to set-up small dis	olay in yard at inst	allation and	d leave	e sign in				
yard for (2) months for purposes of m	arketing our work to the neighborhoo	d.		-					
SUB-TOTAL	_		9			\$	5,401.00		
LIFETIME/TRANSFERABLE WARRANTY	Estimated Time Line	,			Tax and Fees		445.00		
	4-6 week Build Time (Mayb	e sooner)			Sub-Total	Å	5,846.00		
=DocuSioned hv:	1-2 day Installation		Cash(3) and Pre	v Cust (3)discount		346.00		
Monon St			т0		unt of Agreement	-	5,500.00		
-36AF04FFF315491	X		Dalara		posit collected	\$ \$	1,000.00		
			Dalarice	ULLC	ompletion	- P	4,500.00		





















CITY OF ROCKWALL

HISTORIC PRESERVATION ADVISORY BOARD CASE MEMO

PLANNING AND ZONING DEPARTMENT 385 S. GOLIAD STREET • ROCKWALL, TX 75087 PHONE: (972) 771-7745 • EMAIL: PLANNING@ROCKWALL.COM

TO:	Historic Preservation Advisory Board
DATE:	October 19, 2023
APPLICANT:	Morgan Edwards
CASE NUMBER:	H2023-015; Building Permit Fee Waiver for 203 N. Clark Street

The applicant -- *Morgan Edwards* -- is requesting the approval of a *Building Permit Fee Waiver* for the replacement of all the windows on the single-family home. On March 21, 2016, the City Council approved *Resolution No. 16-08* establishing the *Building Permit Fee Waiver Program* to provide an incentive for the rehabilitation or restoration of historic structures and other properties in certain areas of the City. For a residential property to be eligible for the *Building Permit Fee Waiver Program*, the property must be located within the Old Town Rockwall (OTR) Historic District or the Southside Residential Neighborhood Overlay (SRO) District and involve a minimum investment of \$5,000.00 for the rehabilitation or restoration project. Properties classified as <u>Contributing</u> (*i.e. High, Medium, or Low Contributing*) shall be eligible for a full waiver of building permit fees and properties classified as <u>Non-Contributing</u> shall be eligible for a reduction in permit fees of up to 50%. The applicant has provided a scope of work and a valuation of \$5,500.00 for the replacement of all the windows. Based on the property's designation as <u>Non-Contributing Permit Fee would</u> be eligible for a 50% reduction under the *Building Permit Fee Waiver Program*. The estimated building permit fees for these projects are as follows:

PERMIT	FEE
Window Replacement	\$50.00

Should the Historic Preservation Advisory Board (HPAB) approve the request, the total *Building Permit Fee Waiver* request would be for \$25.00. If the Historic Preservation Advisory Board (HPAB) has any questions concerning the applicant's request, staff and the applicant will be present at the <u>October 19, 2023</u> meeting.

	BOARD City of Roo	nd Zoning Department	ION A	DVISORY	NOTE: THE APPL CITY UNTIL THE DIRECTOR	ASE NUMBER:	ONSIDERED ACCEPTED BY THE FOR HAS SIGNED BELOW.
APPLICATION: CERTIFICATE OF AI LOCAL LANDMARK BUILDING PERMIT SMALL MATCHING SPECIAL DISTRICTS IS COLD TOWN ROCKV PLANNED DEVELO DOWNTOWN (DT)	(EVALUATION & D WAIVER & REDUC GRANT APPLICATI ELECT APPLICABLE]: WALL HISTORIC (OT PMENT DISTRICT 5 ENTIAL NEIGHBORH	ESIGNATION TION PROGRAM ON R) DISTRICT		CONTRIBUTING S LANDMARKED HIGH CONTRIB LOW CONTRIB NON-CONTRIB CURRENT LAND I RESIDENTIAL COMMERCIAL	PROPERTY UTING PROPERTY IRIBUTING PROPE UTING PROPERTY UTING PROPERTY	r ERTY ,	
PROPERTY INFO							
ADDRESS	203 V	1. Clark St.					
SUBDIVISION					LOT		BLOCK
		INFORMATION (PLEASE P RIMARY CONTACT?			_		Re Required] Non-profit 🔲 Resident
× /		APPLICANT ARE THE SAME.		OTHER, SPECIFY	:		
OWNER(S) NAME	Morgar	1 edwards	A	PPLICANT(S) NAMI			
ADDRESS	203 n.	1 edwards Clark St. 11, TX 75087		ADDRES	6		
	POCKWA	11, 1× 75087					
PHONE	972-31	0-8885		PHON			
E-MAIL	mbedn	ards 13 Cyahi	DD.COV	1/1 E-MAI			
		OR EVALUATION REQ					
CONSTRUCTION TYPE	[CHECK ONE]:	EXTERIOR ALTERATION		CONSTRUCTION		.	
		RELOCATIONS	Хотн	ER, SPECIFY: W	indow v	eplace	ment
		MOLITION OF THE PROJECT (IF A	PPLICABLE): \$ 5,5	00.00		
FOR LOCAL LANDMAR SIGNIFICANCE, PRESE PROPERTY ARE SUBM	K EVALUATION & L NT CONDITIONS, S ITTED WITH THIS A		TE ANY AD	DITIONAL INFORMAT	ion you may ha	VE CONCERNIN	IG THE PROPERTY, HISTORY,
Veplace	All Wi	ndows					
•							
		EMENT [ORIGINAL SIGNATURI					
I ACKNOWLEDGE T MY KNOWLEDGE. I FOR THIS CASE TO	FURTHERMORE,	D THIS APPLICATION AND TH I UNDERSTAND THAT IT IS N	AT ALL INI ECESSAR	FORMATION CONT Y FOR ME OR A RI	AINED HEREIN EPRESENTATIV	IS TRUE AND E TO BE PRES	CORRECT TO THE BEST O SENT AT A PUBLIC HEARIN

OWNER'S SIGNATURE	Morgan award applicant's SIGNATURE	Morgan elward

HISTORIC PRESERVATION ADVISORY BOARD APPLICATION + CITY OF ROCKWALL + 385 SOUTH GOLIAD STREET + ROCKWAL, TX 75087 + [P] (972) 773-7745





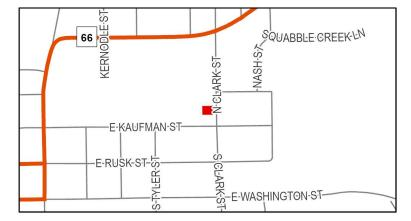
City of Rockwall Planning & Zoning Department 385 S. Goliad Street Rockwall, Texas 75087 (P): (972) 771-7745 (W): www.rockwall.com

The City of Rockwall GIS maps are continually under development and therefore subject to change without notice. While we endeavor to provide timely and accurate information, we make no guarantees. The City of Rockwall makes no warranty, express or implied, including warranties of merchantability and fitness for a particular purpose. Use of the information is the sole responsibility of the user.



City of Rockwall Planning & Zoning Department 385 S. Goliad Street The City of Rockwall GIS maps are continually under development and therefore subject to change without notice. While we endeavor to provide timely and accurate information, we make no guarantees. The City of Rockwall makes no warranty, express or implied, including warranties of Rockwall, Texas 75087 (P): (972) 771-7745 merchantability and fitness for a particular purpose. Use of the information (W): www.rockwall.com is the sole responsibility of the user. Feet 0 40 80 160 240 320 NASH ST E INTERURBAN ST N CLARK ST E KAUFMAN ST RST Legend 💋 Subject Property 200' Buffer Notified Properties ERUSKST

Case Number:	H2023-015
Case Name:	Building Permit Fee Waiver for a
	Non-Contributing Property
Case Type:	Historic
Zoning:	Single-Family 7 (SF-7) District
Case Address:	203 N. Clark Street



Date Saved: 10/3/2023 For Questions on this Case Call: (972) 771-7746

RESIDENT 904 CAMPTON CT ROCKWALL, TX 75032

ROCKWALL COMMUNITY PLAYHOUSE 609 E RUSK ST ROCKWALL, TX 75087

JOHNSON REVOCABLE LIVING TRUST 303 N CLARK ST ROCKWALL, TX 75087

> RAGSDALE DONALD KIRK **706 INTERURBAN ST** ROCKWALL, TX 75087

GATES ROBERT V & CHRISTI C 104 S CLARK ST ROCKWALL, TX 75087

> HARPER I YDIA 601 E KAUFMAN ST ROCKWALL, TX 75087

RESIDENT 202 N CLARK ST ROCKWALL, TX 75087

RESIDENT 1200 CLEVELAND STREET APT 327 DENTON, TX 76201

RICHARD HARRIS AND JUDY HARRIS FAMILY TRUST 201 N CLARK ST ROCKWALL, TX 75087

> DRAPER MIA 203 N CLARK ST ROCKWALL, TX 75087

RAGSDALE DONALD K & FRANCES 202 N CLARK ST ROCKWALL, TX 75087

> HARPER VICKI DAWSON 605 E KAUFMAN ROCKWALL, TX 75087

HARPER VICKI DAWSON 605 E KAUFMAN ROCKWALL, TX 75087

RESIDENT 605 E KAUFMAN ST ROCKWALL, TX 75087

RESIDENT 811 S MAGNOLIA ST ROCKPORT, TX 78382

CLARK JENNIFER A 610 E KAUFMAN ROCKWALL, TX 75087

CAWTHON RICK AND PAULETTE DENISE 205 N CLARK ST ROCKWALL, TX 75087

MCDONALD ROBERT G & MICHELLE A 206 N CLARK ST ROCKWALL, TX 75087

> SOLID ROCK HOLDINGS LLC **702 E INTERURBAN ST** ROCKWALL, TX 75087

FRASIER MICHAEL H AND HEATHER C **510 WILLIAMS** ROCKWALL, TX 75087

> RESIDENT **210 GLENN AVENUE** ROCKWALL, TX 75087

RESIDENT **510 WILLIAMS** ROCKWALL, TX 75087

BRYANT RANDALL E 304 N CLARK ST ROCKWALL, TX 75087

PUBLIC NOTICE

Property Owner and/or Resident of the City of Rockwall:

You are hereby notified that the Historic Preservation Advisory Board will consider the following application:

Case No. H2023-015: Building Permit Fee Waiver for 203 N. Clark Street

Hold a public hearing to discuss and consider a request by Morgan Edwards for the approval of a <u>Building Permit Fee Waiver</u> for the replacement of windows on a Non-Contributing Property being a 0.1150-acre tract of land identified as a portion of Block 22 of the F & M Addition, City of Rockwall, Rockwall County, Texas, zoned Single-Family 7 (SF-7) District, situated within the Old Town Rockwall (OTR) Historic District, addressed as 203 N. Clark Street, and take any action necessary.

For the purpose of considering the effects of such a request, the Historic Preservation Advisory Board will hold a public hearing on <u>Thursday, October 19, 2023 at</u> 6:00 PM. This hearing will be held in the City Council Chambers at City Hall, 385 S. Goliad Street.

As an interested property owner, you are invited to attend these meetings. If you prefer to express your thoughts in writing please return the form to:

Bethany Ross Rockwall Planning and Zoning Dept. 385 S. Goliad Street Rockwall, TX 75087

You may also email your comments to the Planning Department at planning@rockwall.com. If you choose to email the Planning Department please include your name and address for identification purposes.

Your comments must be received by <u>Thursday, October 19, 2023 at 4:00 PM</u> to ensure they are included in the information provided to the Historic Preservation Advisory Board.

Sincerely,

Ryan Miller, AICP Director of Planning & Zoning

- · - PLEASE RETURN THE BELOW FORM - · -

Case No. H2023-015: Building Permit Fee <u>Waiver</u> for 203 N. Clark Street Please place a check mark on the appropriate line below:

I am in favor of the request for the reasons listed below.

I am opposed to the request for the reasons listed below.

Name:	
Address:	

Tex. Loc. Gov. Code, Sec. 211.006 (d) If a proposed change to a regulation or boundary is protested in accordance with this subsection, the proposed change must receive, in order to take effect, the affirmative vote of at least three-fourths of all members of the governing body. The protest must be written and signed by the owners of at least 20 percent of either: (1) the area of the lots or land covered by the proposed change; or (2) the area of the lots or land immediately adjoining the area covered by the proposed change; or (2) the area of the lots or land immediately adjoining the area covered by the proposed change and extending 200 feet from that area.

PLEASE SEE LOCATION MAP OF SUBJECT PROPERTY ON THE BACK OF THIS NOTICE

Morgan Edwards 203 N. Clark Street Rockwall, TX 75087

September 7, 2023

Historic Preservation Board Advisory Committee City of Rockwall – Planning and Zoning Department 385 S. Goliad Street Rockwall, TX 75087

To Whom it May Concern:

I recently purchased 203 N. Clark, a wonderful home located within the Old Town Rockwall Historic District. I am preparing to add new windows, which will total \$5,500. To help offset this expense, I am applying for the Building Permit Waiver & Reduction Program and I am applying for the Small Matching Grant Program. Installing new windows will not only help me conserve energy, but it will also enhance the look of my home.

Your approval of a reduced building permit and a small grant is recommended as I upgrade my home. I am proud to live in the Historic Downtown Rockwall Area and want to improve the property in a manner that will add value to the home and neighborhood. Do not hesitate to contact me at 972-310-8885 or <u>mbedwards13@yahoo.com</u> with any questions. Thank you for your time and consideration.

Sincerely,

morgan edwards

Morgan B. Edwards

	ACRI Winde	ows							
Date of Bid TERMS OF SALE				CURRENCY					
Monday, August 28, 2023	Cash, check or finance			US DOLLAR					
Monday, August 28, 2023 Cash, check or finance CUSTOMER Morgan Edwards 203 North Clark Street Rockwall, TX 75087 214-763-2737 - Mom : 972-310-8885 bsmsedwards@sbcglobal.net COUNTRY OF MANUFACTURE UNITED STATES Sales Person Tony Acri FULL DESCRIPTION OF GOODS FULL DESCRIPTION OF GOODS			Remit To: ACRI WINDOWS 4800 Edgewater Dr. 21 Rowlett, TX 75088 214-242-2325 Fax 214-550-0419 Phone Custom Measure/build, Inst To be installed at customer				Tony Acri 214-853-3799 - Cell stallation & Guarantee/ser		
Millennium Door Products (979	(-98% aparmy officiant)	(11)							
Custom build and install (9) Millenniu			9	\$	589.00	\$	5,301.00		
half screen where opens. (Window fra									
Exterier and white interior)									
Change window style in (5) openings:	Remove (1) 35x68 single hung								
window and replace with (1) 35x68 pi	cture window.								
Remove (1) 33x37 single hung windov	v and replace with a 33x37								
picture window in the kitchen. Remo	ve a 46x65 single hung and			<u> </u>					
relace with a 46x65 picture window.	Remove a 46x61 single hung								
and replace with a 46x61 picture wind	ow. Remove a 31x34 single hung								
and replace with a 30x34 picture wind	dow.								
Include obscurred rain glass in 30x34 l	oath window.					\$	100.00		
Price includes all labor, materials & ta	xes.								
Clean jobsite and haul away all debris.									
Note: 1) Customer to agree to allow	Acri representitive to set-up small dis	olay in yard at inst	allation and	d leave	e sign in				
yard for (2) months for purposes of m	arketing our work to the neighborhoo	d.		-					
SUB-TOTAL	_		9			\$	5,401.00		
LIFETIME/TRANSFERABLE WARRANTY	Estimated Time Line	,			Tax and Fees		445.00		
	4-6 week Build Time (Mayb	e sooner)			Sub-Total	Å	5,846.00		
=DocuSioned hv:	1-2 day Installation		Cash(3) and Pre	v Cust (3)discount		346.00		
Monon St			т0		unt of Agreement	-	5,500.00		
			Dalara		posit collected	\$ \$	1,000.00		
			Dalarice	ULLC	ompletion	Ş	4,500.00		





















CITY OF ROCKWALL

HISTORIC PRESERVATION ADVISORY BOARD CASE MEMO

PLANNING AND ZONING DEPARTMENT 385 S. GOLIAD STREET • ROCKWALL, TX 75087 PHONE: (972) 771-7745 • EMAIL: PLANNING@ROCKWALL.COM

TO:	Historic Preservation Advisory Board
DATE:	October 19, 2023
APPLICANT:	Keith Green
CASE NUMBER:	H2023-016; Certificate of Appropriateness (COA) for 605 E. Washington Street

SUMMARY

Hold a public hearing to discuss and consider a request by Keith Green for the approval of a <u>Certificate of Appropriateness</u> <u>(COA)</u> for a Guest Quarters/Secondary Living Unit on a High Contributing Property being a 0.22-acre tract of land identified as Block 43A of the B. F. Boydston Addition, City of Rockwall, Rockwall County, Texas, zoned Single-Family 7 (SF-7) District, situated within the Old Town Rockwall (OTR) Historic District, addressed as 605 E. Washington Street, and take any action necessary.

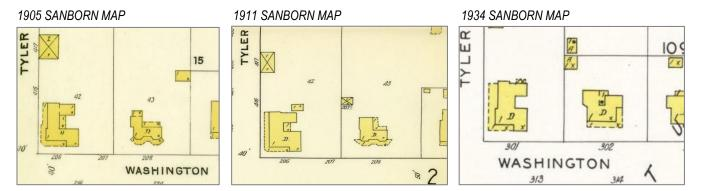
BACKGROUND

According to the 2017 Historic Resource Survey, the subject property is classified as a High-Contributing Property. The 2,884 SF single-family home -- situated on the subject property at 605 E. Washington Street -- was constructed circa 1895 with Folk Victorian stylistic influences. The subject property is a part of the Old Town Rockwall (OTR) Historic District, and was annexed prior to 1900 based on the October 1900 Sanborn Maps. According to Rockwall Central Appraisal District (RCAD), there is a deck that was added in 2006 as well as two (2) storage buildings (150 SF & 40 SF) that were constructed on the subject property in 2012. Also, the 2017 Historic Resource Survey states that the porch has been altered and the doors replaced on the existing single-family home. There was a side addition that is also listed; however, the date is unknown as to when this alteration took place. The figures below -- from the Sanborn Maps -- show a slight change in footprint from 1911 to 1934. According to previous



SUBJECT PROPERTY: NOVEMBER 3, 2014

Historic Resource Surveys, this home was constructed by Professor Alan C. Ater, and has been home to such Rockwallians as E. C. Heaths, L. B. Walker, and Mary Smith.



PURPOSE

The applicant is requesting approval of a Certificate of Appropriateness (COA) for a 350 SF *Guest Quarters/Secondary Living Unit* on the subject property.

ADJACENT LAND USES AND ACCESS

The subject property is located at 605 E. Washington Street. The land uses adjacent to the subject property are as follows:

- North: Directly north of the subject property are five (5) parcels of land within the Old Town Rockwall Historic District (*i.e.* 602, 604, 606, 608, 610 E. Rusk Street and 102 S Clark Street). According to the 2017 Historic Resource Survey, all of these properties are classified as Medium Contributing. Beyond this is E. Rusk Street, which is identified as a A4D (*i.e. major arterial, four [4] lane, divided roadway*) on the Master Thoroughfare Plan contained in the OURHometown Vision 2040 Comprehensive Plan. Beyond this are five (5) parcels of land located within the Old Town Rockwall Historic District. According to the 2017 Historic Resource Survey, two (2) properties (*i.e. 601 & 609 E. Rusk Street*) are considered to be Medium Contributing and two (2) properties (*i.e. 603 & 605 E. Rusk Street*) are classified as Low Contributing. Staff should note that the vacant property at the northwest corner of the intersection of E. Rusk Street and S. Clark Street was recently classified as Low-Contributing when the Old Pump House was removed from the property.
- South: Directly south of the subject is E. Washington Street, which is identified as a A4D (*i.e. major arterial, four [4] lane, divided roadway*) on the City's Master Thoroughfare Plan contained in the OURHometown Vision 2040 Comprehensive Plan. Beyond this are four (4) properties located within the Old Town Rockwall Historic District (*i.e. 602, 606, 608 E Washington Street and 202 S. Clark Street*). According to the 2017 Historic Resource Survey, two (2) properties (*i.e. 606 & 608 E. Washington Street*) are considered Medium Contributing, one (1) property (*i.e. 602 E. Washington Street*) is classified as Low Contributing, and one (1) property (*i.e. 202 S. Clark Street*) is considered Non-Contributing.
- *East*: Directly east of the subject property is a 0.3120-acre parcel of land with a ~2,383 SF single-family home that was constructed in 1899 situated on it. This structure is classified as *Medium Contributing*. Beyond this is S. Clark Street, which is identified as a *Minor Collector* on the Master Thoroughfare Plan contained in the OURHometown Vision 2040 Comprehensive Plan. Beyond this is an 18.407-acre parcel of land owned by the Rockwall Independent School District (RISD) that is contiguous with Howard Dobbs Elementary School.
- <u>West</u>: Directly west of the subject property is a 0.25-acre parcel of land with a ~1,620 single-family home (*i.e. 601 E. Washington Street*) that was constructed in 1910 situated on it. This structure is classified as *Medium Contributing*. Beyond this is S. Tyler Street, which is indicated as a R2 (*i.e. residential, two [2] lane, undivided roadway*) on the Master Thoroughfare Plan contained in the OURHometown Vision 2040 Comprehensive Plan. Beyond this is a 0.23-acre parcel of land with a ~1,969 single-family home (*i.e. 505 E. Washington Street*) that was constructed in 1910 situated on it. This structure is classified as *High Contributing*.

CHARACTERISTICS OF THE PROJECT

The applicant is proposing to construct a new accessory building that will match the existing single-family home. The proposed structure will be a total of 350 SF or 14-feet by 25-feet. The building will be clad in *Hardie Board* and have composite shingle roof. The proposed accessory structure will be situated on a pier-and-beam foundation and will have a height of approximately thirteen (13) feet, seven (7) inches. The applicant has indicated that the structure will have a half-bath making this a *Guest Quarters/Secondary Living Unit*. The applicant has also indicated that electricity will be ran to the structure. Staff should note that there is an existing eight (8) foot by 14-foot (or 112 SF) accessory building and a separate playhouse on the subject property. The proposed *Guest Quarters/Secondary Living Unit* will be taking the place of the playhouse, which will be removed prior to construction. If the applicant's request is approved then there will be a total of two (2) structures on the subject property.

CONFORMANCE TO THE HISTORIC DISTRICT GUIDELINES & CITY'S CODES

According to Subsection 06.03(F), *Certificate of Appropriateness (COA) for Alteration or New Construction*, of Article 05, *District Development Standards*, of the Unified Development Code (UDC), "(t)he provisions of this ordinance [*Historic Overlay (HOV) District*] shall apply only to those properties ... which meet the following criteria: [1] either be a designed historical landmark or be wholly or partially located within a designated historic district, and [2] either be a contributing property as defined by *Subsection B* or be located within 200-feet of a contributing property." In this case, the subject property meets all of the criteria for a property that would require a Certificate of Appropriateness (COA). Specifically, it is situated wholly within the Old Town Rockwall (OTR) Historic District, and is designated as a *High Contributing Property*.

According to Article 13, *Definitions*, of the Unified Development Code (UDC) a *Guest Quarters/Secondary Living Unit* is defined as "(a)n accessory building designed for the temporary occupancy of guests of the primary dwelling for which there is no remuneration and is not rented or otherwise used as separate domicile." According to the *Permissible Use Charts* contained in Article 04, *Permissible Uses*, of the Unified Development Code (UDC) a *Guest Quarters/Secondary Living Unit/Accessory Dwelling Unit* requires a Specific Use Permit (SUP) in a Single-Family 7 (SF-7) District and *-- according to Subsection 02.03 --* is subject to the following *Conditional Land Use Standards*: [1] the structure must be ancillary to a single-family home, [2] the square footage of the structure shall not exceed 30% of the square footage of the primary structure, and [3] the structure may not be sold or conveyed separately from the single-family home without meeting the zoning requirements for the district. In addition to these requirements, a *Guest Quarters/Secondary Living Unit/Accessory Dwelling Unit* is subject to the dimensional requirements contained in Subsection 07.04, *Accessory Structure Development Standards*, of Article 05, *District Development Standards*, and the parking requirements of Article 06, *Parking and Loading*, of the Unified Development Code (UDC). If the applicant's request for a Certificate of Appropriateness if approved then the applicant will have to apply for approval of a Specific Use Permit (SUP) for the *Guest Quarters/Secondary Living Unit*.

According to Subsection 07.04, Accessory Structure Development Standards, of Article 05, District Development Standards, of the Unified Development Code (UDC), the Single-Family 7 (SF-7) District allows a total of two (2) accessory buildings each being 144 SF in size. If a property has an existing accessory building greater than 144 SF, no additional accessory buildings are permitted. In this case, there is an existing 112 SF accessory building and the proposed accessory building will be 350 SF. In addition, this section of the code goes on to state that accessory structures shall not exceed fifteen (15) feet in height. In this case, the proposed total overall height of the *Guest Quarters/Secondary Living Unit* is thirteen (13) feet seven, (7) inches. Based on this, the proposed site plan and the building elevations, the building meets all of the requirements for a *Guest Quarters/Secondary Living Unit* as stipulated by Article 05, *District Development Standards*, of the Unified Development Code (UDC) with the exception of the proposed number of accessory buildings, which will be a discretionary decision for the Planning and Zoning Commission at the time the applicant submits for a Specific Use Permit (SUP).

According to Subsection 06.03(G)(5), *Standards of Approval*, of Article 05, *District Development Standards*, of the Unified Development Code (UDC), "the Historic Preservation Advisory Board (HPAB) must approve the application for a Certificate of Appropriateness if it determines that ... the application will not adversely affect the character of the site; and the proposed work is consistent with the regulations contained in this section [*i.e.*] and proposed preservation criteria ..." While the proposed structure does not appear to impair the historical integrity of the subject property nor negatively impact the adjacent properties, approval of a Certificate of Appropriateness (COA) is a discretionary decision for the Historic Preservation Advisory Board (HPAB). Should the Historic Preservation Advisory Board approve the COA, a recommendation would be forwarded to the Planning and Zoning Commission for the approval of an exception to allow the accessory structure on the subject property.

NOTIFICATIONS

On October 5, 2023, staff mailed 31 property owner notifications to property owners and occupants within 200-feet of the subject property. At the time this report was drafted, staff had not received any notices returned regarding the applicant's request.

CONDITIONS OF APPROVAL

If the Historic Preservation Advisory Board (HPAB) chooses to approve the request for a <u>Certificate of Appropriateness (COA)</u>, staff would propose the following conditions of approval:

- (1) The applicant will need to submit a request for a *Specific Use Permit (SUP)* for an accessory structure to the Planning and Zoning Department prior to the construction of the building.
- (2) Any construction resulting from the approval of this request shall conform to the requirements set forth by the Unified Development Code (UDC), the International Building Code (IBC), the Rockwall Municipal Code of Ordinances, city adopted engineering and fire codes and with all other applicable regulatory requirements administered and/or enforced by the state and federal government.

	BOARD City of Rock	d Zoning Department d Street	IA NC	DVISORY	<u>NO</u> CIT	<u>TE:</u> THE APPLIC Y UNTIL THE PL DIRECTOR OI DAT	SE NUMBER:		
APPLICATION: CERTIFICATE OF APP LOCAL LANDMARK E BUILDING PERMIT W SMALL MATCHING G SPECIAL DISTRICTS [SELE OLD TOWN ROCKWA PLANNED DEVELOPN SOUTHSIDE RESIDEN DOWNTOWN (DT) D	VALUATION & DE YAIVER & REDUCT RANT APPLICATIC CT APPLICABLE]: ALL HISTORIC (OTF MENT DISTRICT 50 TIAL NEIGHBORH	SIGNATION ION PROGRAM DN R) DISTRICT		CONTRIBUTING S LANDMARKED HIGH CONTRIE MEDIUM CON LOW CONTRIB NON-CONTRIE CURRENT LAND RESIDENTIAL COMMERCIAL	D PROP BUTING ITRIBU ^T BUTING BUTING	ERTY 5 PROPERTY TING PROPER 5 PROPERTY 5 PROPERTY	ТҮ		
PROPERTY INFO		EASE PRINT]							
ADDRESS									
SUBDIVISION						LOT		BLOCK	
OWNER/APPLICA	NT/AGENT I	NFORMATION [PLEASE PRI	INT/CHECI	K THE PRIMARY COM	NTACT/	ORIGINAL SI	GNATURES ARE	E REQUIRED]	
IS THE OWNER OF THE P	ROPERTY THE PF	RIMARY CONTACT? 🗌 YES 🗌 N	O Al	PPLICANT(S) IS/ARE:	: 🗆 (OWNER	TENANT 🗌 N	ON-PROFIT	RESIDENT
CHECK THIS BOX I	F OWNER AND A	APPLICANT ARE THE SAME.		OTHER, SPECIFY	Y:				
OWNER(S) NAME			A	PPLICANT(S) NAM	1E				
ADDRESS				ADDRES	SS				
PHONE				PHON	IE				
E-MAIL				E-MAI	IL				
SCOPE OF WORK	REASON F	OR EVALUATION REQU	IEST [PI	LEASE PRINT]					
CONSTRUCTION TYPE [C	HECK ONE]:	EXTERIOR ALTERATION	NEW	CONSTRUCTION		ADDITION			
				ER, SPECIFY:					
ESTIMATED COST OF CO	INSTRUCTION/DEI	MOLITION OF THE PROJECT (IF AP	PLICABLE): \$					
FOR LOCAL LANDMARK	EVALUATION & D. CONDITIONS, ST	ROVIDED BELOW OR ON A SEPAR ESIGNATION REQUESTS INDICATE ATUS, CURRENT OR PAST USE(S) PLICATION.	e any adi	DITIONAL INFORMAT	TION Y	ou may hav	E CONCERNING	G THE PROPER	RTY, HISTORY,
OWNER & APPLIC	ANT STATE	MENT [ORIGINAL SIGNATURES		ED]					
I ACKNOWLEDGE TH	AT I HAVE READ JRTHERMORE, I) THIS APPLICATION AND THA UNDERSTAND THAT IT IS NE	T ALL IN	FORMATION CONT					

OWNER'S SIGNATURE

APPLICANT'S SIGNATURE





City of Rockwall Planning & Zoning Department 385 S. Goliad Street Rockwall, Texas 75087 (P): (972) 771-7745 (W): www.rockwall.com

The City of Rockwall GIS maps are continually under development and therefore subject to change without notice. While we endeavor to provide timely and accurate information, we make no guarantees. The City of Rockwall makes no warranty, express or implied, including warranties of merchantability and fitness for a particular purpose. Use of the information is the sole responsibility of the user.



City of Rockwall Planning & Zoning Department 385 S. Goliad Street The City of Rockwall GIS maps are continually under development and therefore subject to change without notice. While we endeavor to provide timely and accurate information, we make no guarantees. The City of Rockwall makes no warranty, express or implied, including warranties of Rockwall, Texas 75087 (P): (972) 771-7745 merchantability and fitness for a particular purpose. Use of the information (W): www.rockwall.com is the sole responsibility of the user. Feet N CLARK ST 280 70 140 210 0 35 N TYLER E RUSK ST S CLARK ST S TYLER ST **E WASHINGTON ST** Legend Subject Property 200' Buffer Notified Properties

Case Number: Case Name: Case Type: Zoning: Case Address: H2023-014 COA for High Contributing Property Historic Single-Family 7 (SF-7) District 605 E. Washington Street



SMILEY KAREN APRIL 605 E RUSK ROCKWALL, TX 75087

BRUCE JAMES E JR & SHERYL 602 EWASHINGTON ROCKWALL, TX 75087

> RICH LISA 202 S CLARK ST ROCKWALL, TX 75087

INTEGRITY ALL CASH HOME BUYERS LLC 603 E RUSK ROCKWALL, TX 75087

ROCKWALL COMMUNITY PLAYHOUSE 609 E RUSK ROCKWALL, TX 75087

COX GERALD GLEN AND ROSALBA CARRASCO 106 S CLARK ST ROCKWALL, TX 75087

> ROBINSON NELDA 602 E RUSK ROCKWALL, TX 75087

QUINTON BILLY & AUTUMN 601 E RUSK ST ROCKWALL, TX 75087

> RESIDENT 3435 HWY 276 ROCKWALL, TX 75087

RESIDENT 520 E WASHINGTON STREET ROCKWALL, TX 75087 DUTT JOHN RICHARD JR ETUX 505 E WASHINGTON ROCKWALL, TX 75087

> CARSON HEATHER 606 E WASHINGTON ROCKWALL, TX 75087

MUNSON PARTNERS 1 LLC 204 S CLARK ST ROCKWALL, TX 75087

> GLASS JERRY 601 E WASHINGTON ROCKWALL, TX 75087

REEVES ASHLEY ELLEN & DANIEL GARRET 609 E WASHINGTON ROCKWALL, TX 75087

> WILLIAMS JERRY LANE 608 E RUSK ROCKWALL, TX 75087

HORNER ANDREA J 604 E RUSK ROCKWALL, TX 75087

RESIDENT P.O. BOX 3061 WARMINSTER, PA 18974

RESIDENT 7340 BAKER BLVD #392 RICHLAND HILLS, TX 76118

RESIDENT 815 T L TOWNSEND STE 100 ROCKWALL, TX 75087 BIRKENBACK JOSSEPH M & OLGA M 506 E RUSK ST ROCKWALL, TX 75087

RICHARD HARRIS AND JUDY HARRIS FAMILY TRUST 211 TYLER ST ROCKWALL, TX 75087

> WALLACE DUSTIN & KATHERINE 608 WASHINGTON ROCKWALL, TX 75087

GREEN JAMES KEITH II & HOLLY NICOLE 605 E WASHINGTON ROCKWALL, TX 75087

> BETHEL TEMPLE BAPTIST 210 TYLER ST ROCKWALL, TX 75087

SMITH GREGORY P & MARILYN 610 E RUSK ROCKWALL, TX 75087

KINSEY DONALD H & TARI L 102 S CLARK ST ROCKWALL, TX 75087

> RESIDENT 210 GLENN AVENUE ROCKWALL, TX 75087

RESIDENT 301 MEADOWDALE DR ROCKWALL, TX 75087

RESIDENT 2 MANOR COURT HEATH, TX 758032 RESIDENT 102 N TYLER ST ROCKWALL, TX 758087

PUBLIC NOTICE

Property Owner and/or Resident of the City of Rockwall:

You are hereby notified that the Historic Preservation Advisory Board will consider the following application:

Case No. H2023-016: Certificate of Appropriateness for 605 E. Washington Street

Hold a public hearing to discuss and consider a request by Keith Green for the approval of a <u>Certificate of Appropriateness (COA)</u> for an accessory building on a High Contributing Property being a 0.22-acre tract of land identified as Block 43A of the B. F. Boydston Addition, City of Rockwall, Rockwall County, Texas, zoned Single-Family 7 (SF-7) District, situated within the Old Town Rockwall (OTR) Historic District, addressed as 605 E. Washington Street, and take any action necessary.

For the purpose of considering the effects of such a request, the Historic Preservation Advisory Board will hold a public hearing on <u>Thursday, October 19, 2023 at</u> 6:00 PM. This hearing will be held in the City Council Chambers at City Hall, 385 S. Goliad Street.

As an interested property owner, you are invited to attend these meetings. If you prefer to express your thoughts in writing please return the form to:

Angelica Guevara Rockwall Planning and Zoning Dept. 385 S. Goliad Street Rockwall, TX 75087

You may also email your comments to the Planning Department at planning@rockwall.com. If you choose to email the Planning Department please include your name and address for identification purposes.

Your comments must be received by <u>Thursday, October 19, 2023 at 4:00 PM</u> to ensure they are included in the information provided to the Historic Preservation Advisory Board.

Sincerely,

Ryan Miller, AICP Director of Planning & Zoning

- - PLEASE RETURN THE BELOW FORM - -

Case No. H2023-016: Certificate of Appropriateness for 605 E. Washington Street Please place a check mark on the appropriate line below:

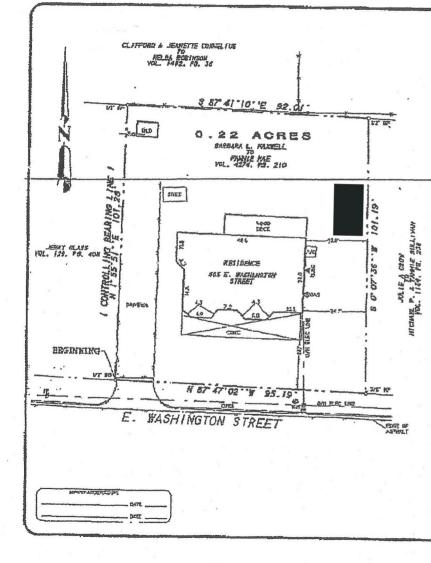
I am in favor of the request for the reasons listed below.

I am opposed to the request for the reasons listed below.

Name:	
Address:	

Tex. Loc. Gov. Code, Sec. 211.006 (d) If a proposed change to a regulation or boundary is protested in accordance with this subsection, the proposed change must receive, in order to take effect, the affirmative vote of at least three-fourths of all members of the governing body. The protest must be written and signed by the owners of at least 20 percent of either: (1) the area of the lots or land covered by the proposed change; or (2) the area of the lots or land immediately adjoining the area covered by the proposed change; or (2) the area of the lots or land immediately adjoining the area covered by the proposed change and extending 200 feet from that area.

PLEASE SEE LOCATION MAP OF SUBJECT PROPERTY ON THE BACK OF THIS NOTICE



DESCRIPTION

As the contain lot, hand or pained of land situated in the B.F. BOYDSTLIN SURVEY, ABSTRACT KD. 14, Che or Rodowsh, Rodowsh County, Teoror, and being at of a track as described in 8 Subsibility Instative dend from Berket L. Hannah is Franke Mase are inform as Foricrai Nethens the Subsibility Association, dated Normality 1, 2006 and being records in Valence 4274, Pape 2100 his Real Property Records of Rechard County, Tucke, and being more patientary described as follows

BEGENNING at a 1/2" for not with relice placin can standad "K.S.C.I. RPLS 6034" pot for comer in the Mach repro-or-way like of E. Yinshington Sircel 60" R.O.W.) at the Southwest constrain said has tractained the Southwast contror of a We parce tractain to startime in a Deed to Jarry Gens and wite, Jo Kap Class, as recorded in Volume 128, Page 405 of the Real Property Records of Rectoral Control, Tama;

THENCE N. 01 deg. 25 min. \$1 eve. E. (Controlling boaring Jus) where the first line of \$260 Just access \$22. a distance of 101.25 level to a \$27 ison nod found for commen

THENCE 5. 87 dog. 41 min. 30 acc. E. a distance of 92.01 feet to a 1/2" how red for corner at two Northwest corner on a hard of fard as described in a Wasserbudged from doile A. Cowrig Mained F. Suffran and Tammic Bullions, as recorded in Vourne 1134. Page 238 of the Real Property Records of Rockwat County, Young

THENCE S. 60 dog. 07 min, 36 sec. W. slosp the West Eas of sed Suitvan tost, a distance of 101.19 feet to a 37 kDa had bund for conserts ha North Fre of E. Visshington Securit

THENCE N. 87 deg. 47 min. 92 sea. W. along said right alway are, a distance of \$5,19 feel to the POINT OF BEGINRING and postaining C.22 acres of lead.

NOTES

NO LES 1) According to F.E.M.A. Flood Insurance Rate Man. Community Panel No. 480547 0005 C dates Jane 16, 1952. This property tas in Zone X. This property dots not appear to be within a 100-year Scord plan.

2) BEARING SOURCE RECORDED DEED IN VOL. 4274, PE. 210, R.P.R.R.C.T.

3) ALL 1/2" IRS ARE CAPPED WITH YELLOW PLASTIC CLPS "RE.C.I. RPLS 5034"

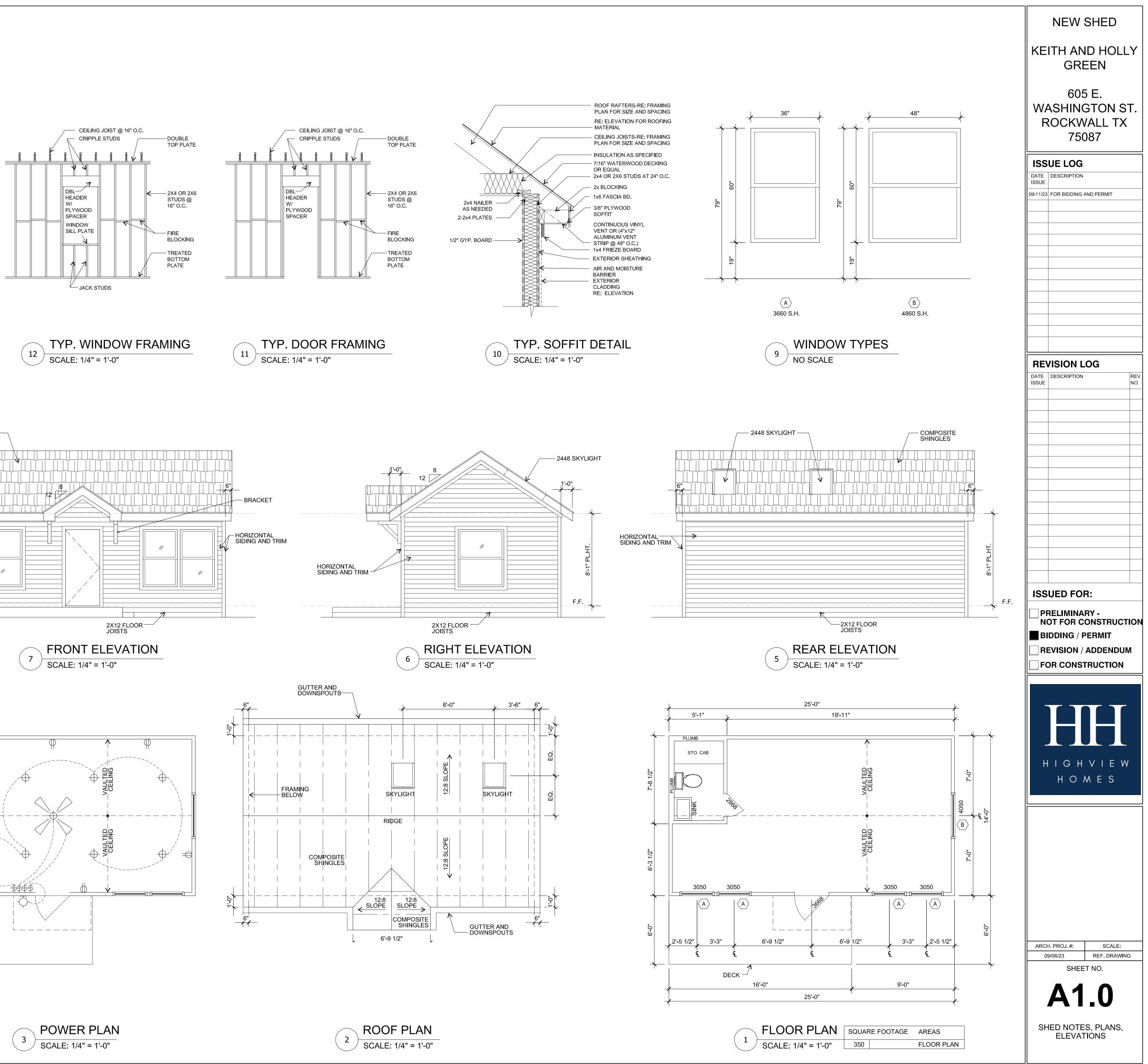
SURVEYOR'S CERTEICATE

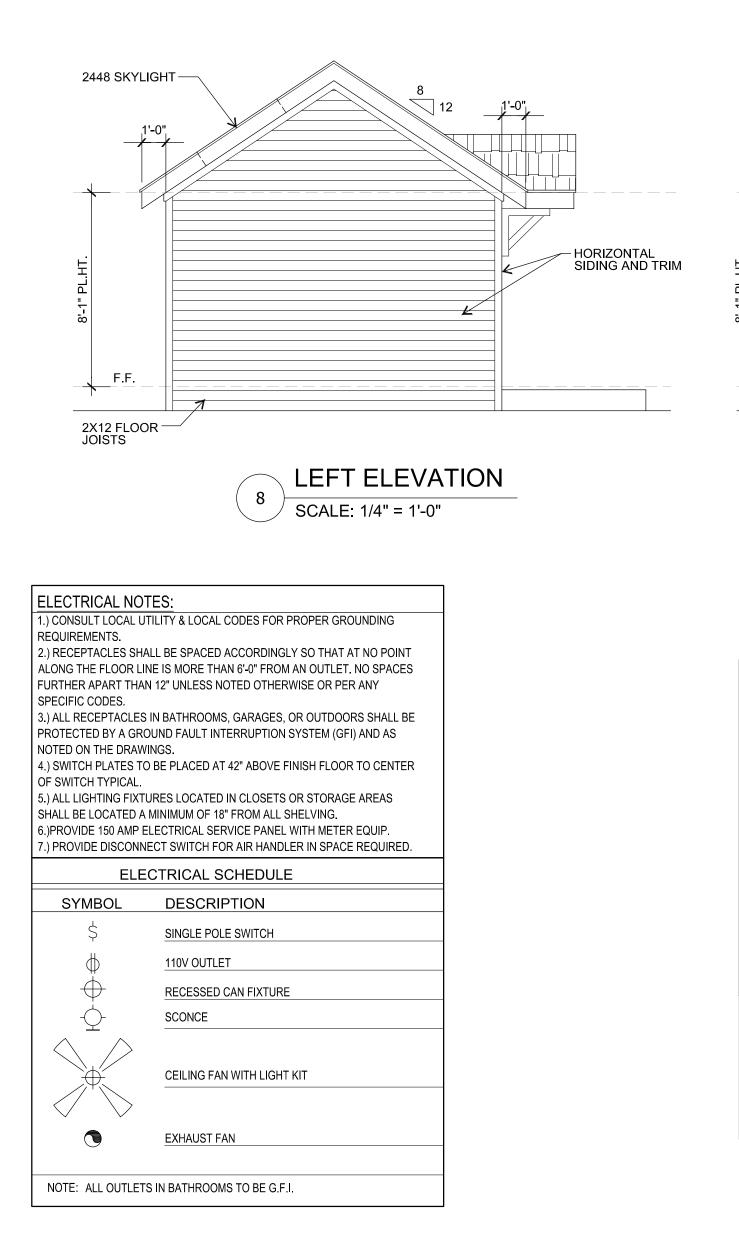
L Harold D. Feitz, III, Registared Frückenbraf Land Survey in Ita 5034, do hereby certify that the above risk of the monarity surveyed for Alegalication of the Court Mark State (Court) and the Court of the monarity surveyed to the Court of the Court of

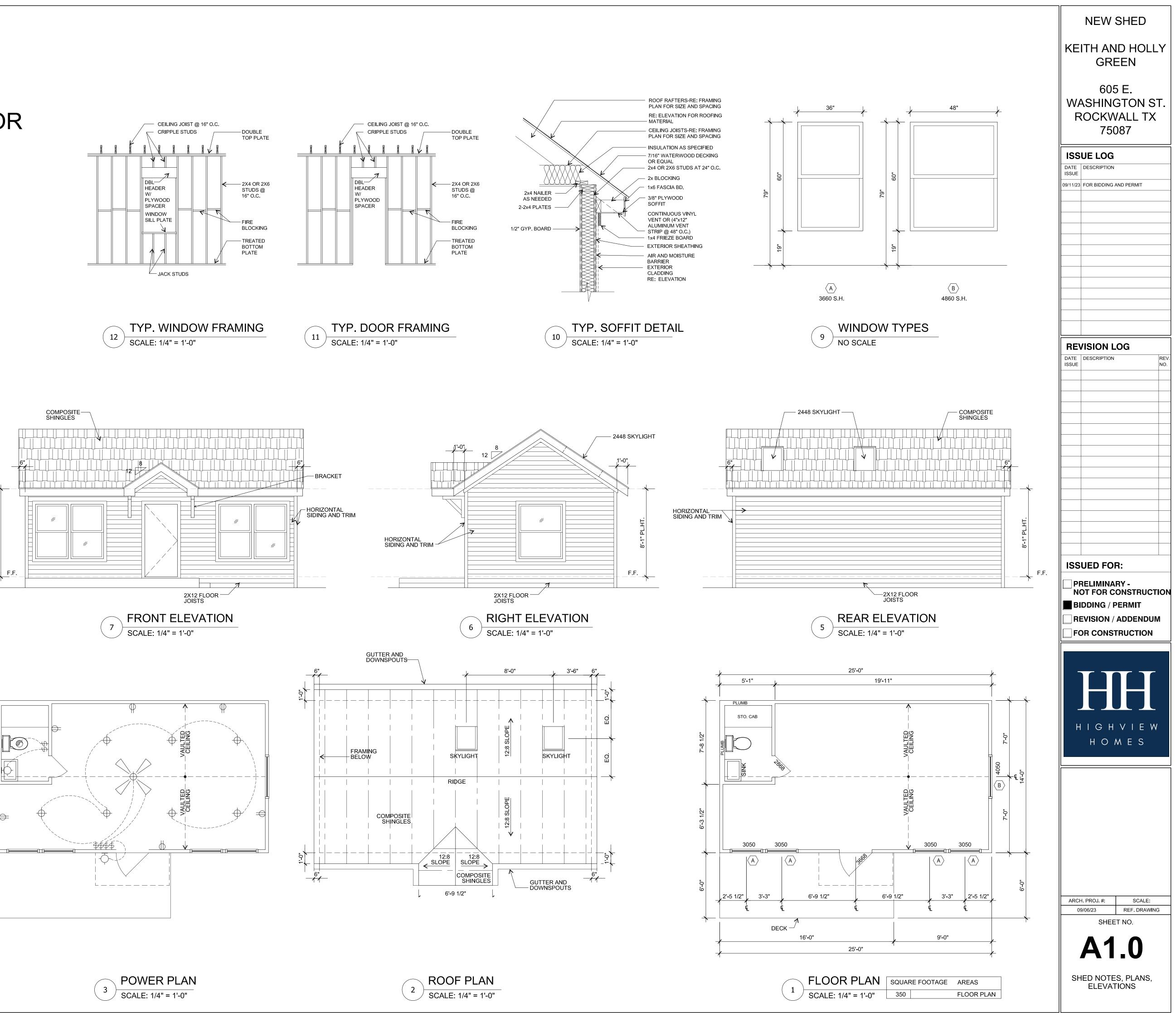


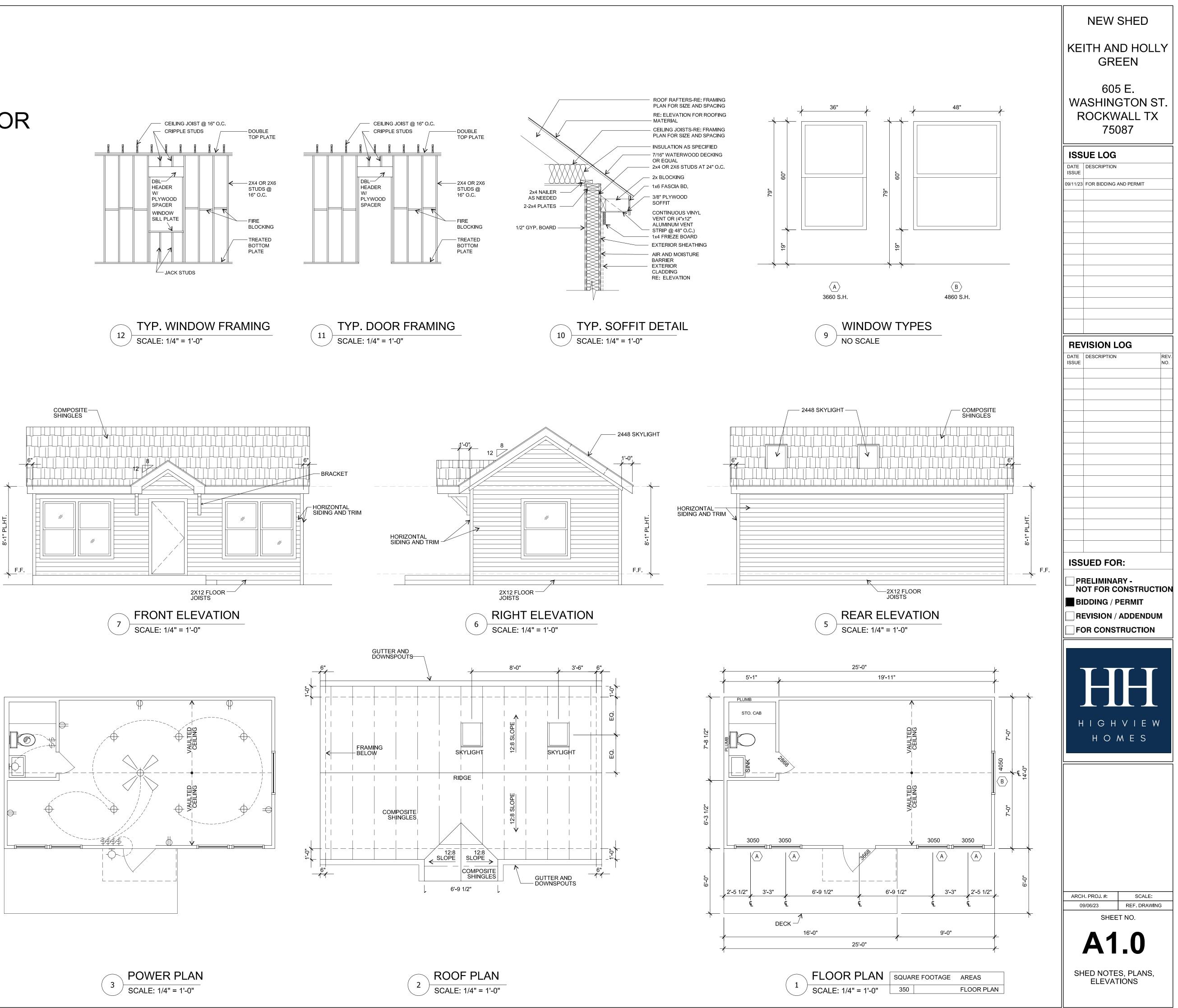
A NEW BACKYARD SHED FOR KEITH AND HOLLY GREEN

605 E. WASHINGTON ST. ROCKWALL 75087





























CITY OF ROCKWALL

HISTORIC PRESERVATION ADVISORY BOARD CASE MEMO

PLANNING AND ZONING DEPARTMENT 385 S. GOLIAD STREET • ROCKWALL, TX 75087 PHONE: (972) 771-7745 • EMAIL: PLANNING@ROCKWALL.COM

TO:	Historic Preservation Advisory Board
DATE:	October 19, 2023
APPLICANT:	Keith Green
CASE NUMBER:	H2023-017; Small Matching Grant for 605 E. Washington Street

On September 12, 2023, staff received applications for a Certificate of Appropriateness (COA) [*H2023-013*], a Building Permit Fee Waiver [*H2023-015*] and a Small Matching Grant [*H2023-017*] from the property owner -- *Keith Green* -- for the purpose of constructing a 350 SF *Guest Quarters/Secondary Living Unit* on the subject property. The subject property is located at 605 E. Washington Street and is designated as a *High-Contributing Property*. According to Section 08, *Small Matching Grants*, of Article 11, *Development Applications and Review Procedures*, of the Unified Development Code (UDC), residential properties located within the Old Town Rockwall (OTR) Historic District or the Southside Residential Neighborhood Overlay (SRO) District that are *Contributing (i.e. High, Medium, or Low Contributing)* shall be eligible for a total grant amount up to \$1,000.00. In this case, the subject property is located within the Old Town Rockwall (OTR) District and is classified as a *High-Contributing Property*. The project includes improvements that will be visible from the street (*i.e. adding a Guest Quarters/Secondary Living Unit that will match the primary structure*) and based on the applicant's scope of work, the property is eligible for matching funds. The total valuation of the project provided by the applicant is \$20,000.00, making the project eligible for a *Small Matching Grant* of up to \$1,000.00; however, approval of this request is discretionary decision for the Historic Preservation Advisory Board (HPAB). As of October 1, 2023, the Historic Preservation Advisory Board (HPAB) has not approved any *Small Matching Grants* for FY2024. Should this request be approved, the *Small Matching Grants Fund* would be reduced to \$4,000.00.

	BOARD City of Rock	d Zoning Department d Street	IA NC	DVISORY	<u>NO</u> CIT	<u>TE:</u> THE APPLIC Y UNTIL THE PL DIRECTOR OI DAT	SE NUMBER:		
APPLICATION: CERTIFICATE OF APP LOCAL LANDMARK E BUILDING PERMIT W SMALL MATCHING G SPECIAL DISTRICTS [SELE OLD TOWN ROCKWA PLANNED DEVELOPN SOUTHSIDE RESIDEN DOWNTOWN (DT) D	VALUATION & DE YAIVER & REDUCT RANT APPLICATIC CT APPLICABLE]: ALL HISTORIC (OTF MENT DISTRICT 50 TIAL NEIGHBORH	SIGNATION ION PROGRAM DN R) DISTRICT		CONTRIBUTING S LANDMARKED HIGH CONTRIE MEDIUM CON LOW CONTRIB NON-CONTRIE CURRENT LAND RESIDENTIAL COMMERCIAL	D PROP BUTING ITRIBU ^T BUTING BUTING	ERTY 5 PROPERTY TING PROPER 5 PROPERTY 5 PROPERTY	ТҮ		
PROPERTY INFO		EASE PRINT]							
ADDRESS									
SUBDIVISION						LOT		BLOCK	
OWNER/APPLICA	NT/AGENT I	NFORMATION [PLEASE PRI	INT/CHECI	K THE PRIMARY COM	NTACT/	ORIGINAL SI	GNATURES ARE	E REQUIRED]	
IS THE OWNER OF THE P	ROPERTY THE PF	RIMARY CONTACT? 🗌 YES 🗌 N	O Al	PPLICANT(S) IS/ARE:	: 🗆 (TENANT 🗌 N	ON-PROFIT	RESIDENT
CHECK THIS BOX I	F OWNER AND A	APPLICANT ARE THE SAME.		OTHER, SPECIFY	Y:				
OWNER(S) NAME			A	PPLICANT(S) NAM	1E				
ADDRESS				ADDRES	SS				
PHONE				PHON	IE				
E-MAIL				E-MAI	IL				
SCOPE OF WORK	REASON F	OR EVALUATION REQU	IEST [PI	LEASE PRINT]					
CONSTRUCTION TYPE [C	HECK ONE]:	EXTERIOR ALTERATION	NEW	CONSTRUCTION		ADDITION			
				ER, SPECIFY:					
ESTIMATED COST OF CO	INSTRUCTION/DEI	MOLITION OF THE PROJECT (IF AP	PLICABLE): \$					
FOR LOCAL LANDMARK	EVALUATION & D. CONDITIONS, ST	ROVIDED BELOW OR ON A SEPAR ESIGNATION REQUESTS INDICATE ATUS, CURRENT OR PAST USE(S) PLICATION.	e any adi	DITIONAL INFORMAT	TION Y	ou may hav	E CONCERNING	G THE PROPER	RTY, HISTORY,
OWNER & APPLIC	ANT STATE	MENT [ORIGINAL SIGNATURES		ED]					
I ACKNOWLEDGE TH	AT I HAVE READ JRTHERMORE, I) THIS APPLICATION AND THA UNDERSTAND THAT IT IS NE	T ALL IN	FORMATION CONT					

OWNER'S SIGNATURE

APPLICANT'S SIGNATURE





City of Rockwall Planning & Zoning Department 385 S. Goliad Street Rockwall, Texas 75087 (P): (972) 771-7745 (W): www.rockwall.com

The City of Rockwall GIS maps are continually under development and therefore subject to change without notice. While we endeavor to provide timely and accurate information, we make no guarantees. The City of Rockwall makes no warranty, express or implied, including warranties of merchantability and fitness for a particular purpose. Use of the information is the sole responsibility of the user.



City of Rockwall Planning & Zoning Department 385 S. Goliad Street The City of Rockwall GIS maps are continually under development and therefore subject to change without notice. While we endeavor to provide timely and accurate information, we make no guarantees. The City of Rockwall makes no warranty, express or implied, including warranties of Rockwall, Texas 75087 merchantability and fitness for a particular purpose. Use of the information (P): (972) 771-7745 (W): www.rockwall.com is the sole responsibility of the user. Feet N CLARK ST 210 N TYLER 280 70 140 0 35 E RUSK ST S CLARK ST S TYLER ST **E WASHINGTON ST** Legend Subject Property 200' Buffer Notified Properties

Case Number: H2023-017 Small Matching Grant for a Case Name: **High-Contributing Property** Case Type: Historic Zoning: Single-Family 7 (SF-7) District 605 E. Washington Street Case Address:

N OLIVE-ST

S

Date Saved: 9/27/2023 For Questions on this Case Call: (972) 771-7746 SMILEY KAREN APRIL 605 E RUSK ROCKWALL, TX 75087

BRUCE JAMES E JR & SHERYL 602 EWASHINGTON ROCKWALL, TX 75087

> RICH LISA 202 S CLARK ST ROCKWALL, TX 75087

INTEGRITY ALL CASH HOME BUYERS LLC 603 E RUSK ROCKWALL, TX 75087

ROCKWALL COMMUNITY PLAYHOUSE 609 E RUSK ROCKWALL, TX 75087

COX GERALD GLEN AND ROSALBA CARRASCO 106 S CLARK ST ROCKWALL, TX 75087

> ROBINSON NELDA 602 E RUSK ROCKWALL, TX 75087

QUINTON BILLY & AUTUMN 601 E RUSK ST ROCKWALL, TX 75087

> RESIDENT 3435 HWY 276 ROCKWALL, TX 75087

RESIDENT 520 E WASHINGTON STREET ROCKWALL, TX 75087 DUTT JOHN RICHARD JR ETUX 505 E WASHINGTON ROCKWALL, TX 75087

> CARSON HEATHER 606 E WASHINGTON ROCKWALL, TX 75087

MUNSON PARTNERS 1 LLC 204 S CLARK ST ROCKWALL, TX 75087

> GLASS JERRY 601 E WASHINGTON ROCKWALL, TX 75087

REEVES ASHLEY ELLEN & DANIEL GARRET 609 E WASHINGTON ROCKWALL, TX 75087

> WILLIAMS JERRY LANE 608 E RUSK ROCKWALL, TX 75087

HORNER ANDREA J 604 E RUSK ROCKWALL, TX 75087

RESIDENT P.O. BOX 3061 WARMINSTER, PA 18974

RESIDENT 7340 BAKER BLVD #392 RICHLAND HILLS, TX 76118

RESIDENT 815 T L TOWNSEND STE 100 ROCKWALL, TX 75087 BIRKENBACK JOSSEPH M & OLGA M 506 E RUSK ST ROCKWALL, TX 75087

RICHARD HARRIS AND JUDY HARRIS FAMILY TRUST 211 TYLER ST ROCKWALL, TX 75087

> WALLACE DUSTIN & KATHERINE 608 WASHINGTON ROCKWALL, TX 75087

GREEN JAMES KEITH II & HOLLY NICOLE 605 E WASHINGTON ROCKWALL, TX 75087

> BETHEL TEMPLE BAPTIST 210 TYLER ST ROCKWALL, TX 75087

SMITH GREGORY P & MARILYN 610 E RUSK ROCKWALL, TX 75087

KINSEY DONALD H & TARI L 102 S CLARK ST ROCKWALL, TX 75087

> RESIDENT 210 GLENN AVENUE ROCKWALL, TX 75087

RESIDENT 301 MEADOWDALE DR ROCKWALL, TX 75087

RESIDENT 2 MANOR COURT HEATH, TX 758032 RESIDENT 102 N TYLER ST ROCKWALL, TX 758087

PUBLIC NOTICE

Property Owner and/or Resident of the City of Rockwall:

You are hereby notified that the Historic Preservation Advisory Board will consider the following application:

Case No. H2023-017: Small Matching Grant for 605 E. Washington Street

Hold a public hearing to discuss and consider a request by Keith Green for the approval of a <u>Certificate of Appropriateness (COA)</u> for an accessory building on a High Contributing Property being a 0.22-acre tract of land identified as Block 43A of the B. F. Boydston Addition, City of Rockwall, Rockwall County, Texas, zoned Single-Family 7 (SF-7) District, situated within the Old Town Rockwall (OTR) Historic District, addressed as 605 E. Washington Street, and take any action necessary.

For the purpose of considering the effects of such a request, the Historic Preservation Advisory Board will hold a public hearing on <u>Thursday, October 19, 2023 at</u> 6:00 PM. This hearing will be held in the City Council Chambers at City Hall, 385 S. Goliad Street.

As an interested property owner, you are invited to attend these meetings. If you prefer to express your thoughts in writing please return the form to:

Angelica Guevara Rockwall Planning and Zoning Dept. 385 S. Goliad Street Rockwall, TX 75087

You may also email your comments to the Planning Department at planning@rockwall.com. If you choose to email the Planning Department please include your name and address for identification purposes.

Your comments must be received by <u>Thursday, October 19, 2023 at 4:00 PM</u> to ensure they are included in the information provided to the Historic Preservation Advisory Board.

Sincerely,

Ryan Miller, AICP Director of Planning & Zoning

- - PLEASE RETURN THE BELOW FORM - -

Case No. H2023-017: Small Matching Grant for 605 E. Washington Street Please place a check mark on the appropriate line below:


I am in favor of the request for the reasons listed below.

I am opposed to the request for the reasons listed below.

Name:	
Address:	

Tex. Loc. Gov. Code, Sec. 211.006 (d) If a proposed change to a regulation or boundary is protested in accordance with this subsection, the proposed change must receive, in order to take effect, the affirmative vote of at least three-fourths of all members of the governing body. The protest must be written and signed by the owners of at least 20 percent of either: (1) the area of the lots or land covered by the proposed change; or (2) the area of the lots or land immediately adjoining the area covered by the proposed change; or (2) the area of the lots or land immediately adjoining the area covered by the proposed change and extending 200 feet from that area.

PLEASE SEE LOCATION MAP OF SUBJECT PROPERTY ON THE BACK OF THIS NOTICE



DESCRIPTION

As the contain lot, hand or pained of land situated in the B.F. BOYDSTLIN SURVEY, ABSTRACT KD. 14, Che or Rodowsh, Rodowsh County, Teoror, and being at of a track as described in 8 Subsibility Instative dend from Berket L. Hannah is Franke Mase are inform as Foricrai Netheral table Association, dated Normality 1, 2006 and being records in Valence 4274, Page 2100 his Real Property Records of Rechard County, Tucke, and being more patientary described as follows

BEGENNING at a 1/2" for not with relice placin can standad "K.S.C.I. RPLS 6034" pot for comer in the Mach repro-or-way like of E. Yinshington Sircel 60" R.O.W.) at the Southwest constrain said has tractained the Southwast contror of a We parce tractain to startime in a Deed to Jarry Gens and wite, Jo Kap Class, as recorded in Volume 128, Page 405 of the Real Property Records of Rectoral Control, Tama;

THENCE N. 01 deg. 25 min. \$1 eve. E. (Controlling boaring Jus) where the East line of \$260 Just access \$22. a distance of 101.25 level to a \$27 ison nod found for commen

THENCE 5. 87 dog. 41 min. 30 acc. E. a distance of 92.01 feet to a 1/2" how red for corner at two Northwest corner on a hard of fard as described in a Wasserbudged from doile A. Cowrig Mained F. Suffran and Tammic Bullions, as recorded in Vourne 1134. Page 238 of the Real Property Records of Rockwat County, Young

THENCE S. 60 dog. 07 min, 36 sec. W. slosp the West Eas of sed Suitvan tost, a distance of 101.19 feet to a 37 kDa had bund for conserts ha North Fre of E. Visshington Securit

THENCE N. 87 deg. 47 min. 92 sea. W. along said right alway are, a distance of \$5,19 feel to the POINT OF BEGINRING and postaining C.22 acres of lead.

NOTES

NO LES 1) According to F.E.M.A. Flood Insurance Rate Man. Community Panel No. 480547 0005 C dates Jane 16, 1952. This property tas in Zone X. This property dots not appear to be within a 100-year Scord plan.

2) BEARING SOURCE RECORDED DEED IN VOL. 4274, PE. 210, R.P.R.R.C.T.

3) ALL 1/2" IRS ARE CAPPED WITH YELLOW PLASTIC CLPS "RE.C.I. RPLS 5034"

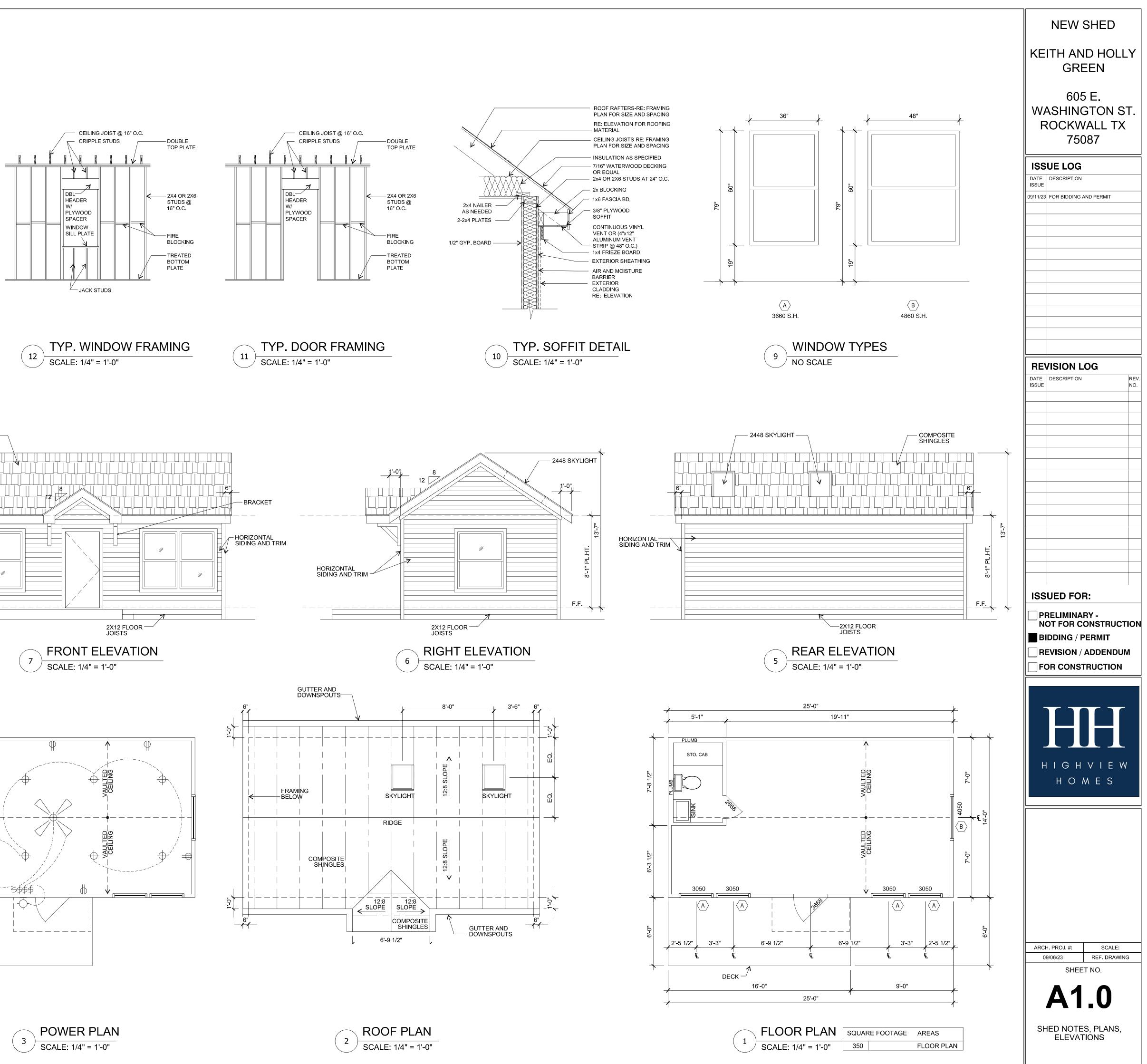
SURVEYOR'S CERTEICATE

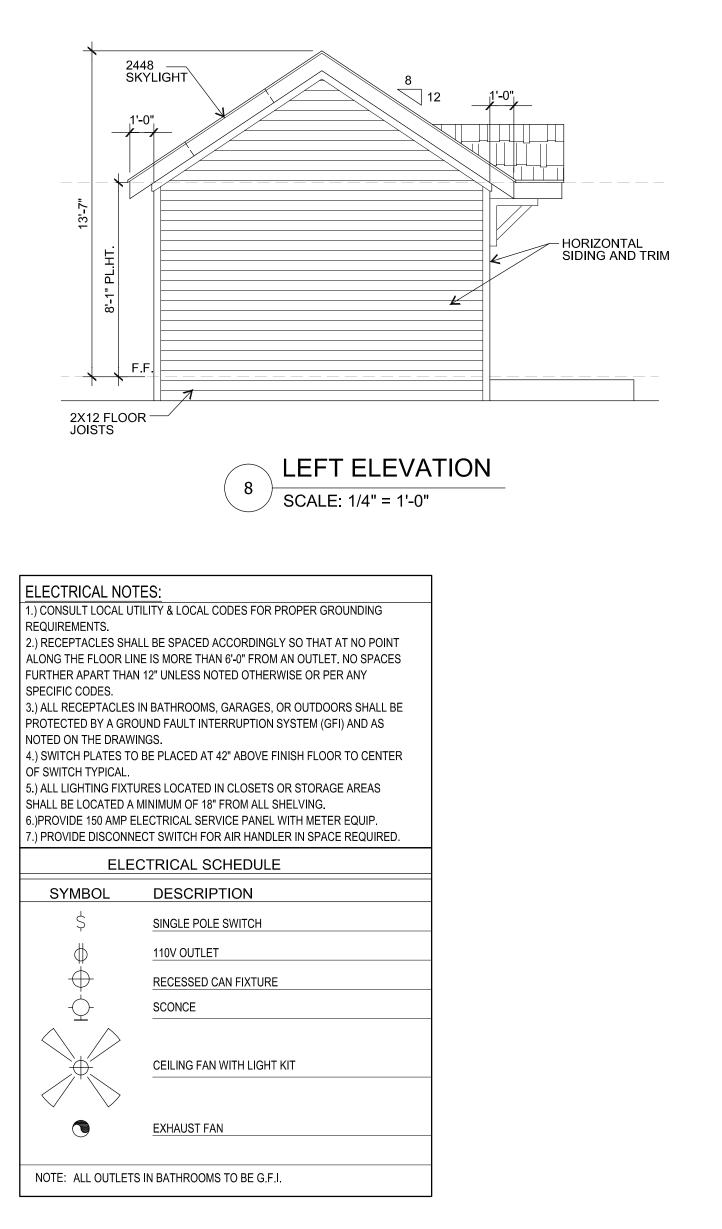
L Harold D. Feitz, III, Registared Frückenbraf Land Survey in Ita 5034, do hereby certify that the above risk of the monarity surveyed for Alegalication of the Court Mark State (Court) and the Court of the monarity surveyed to the Court of the Court of

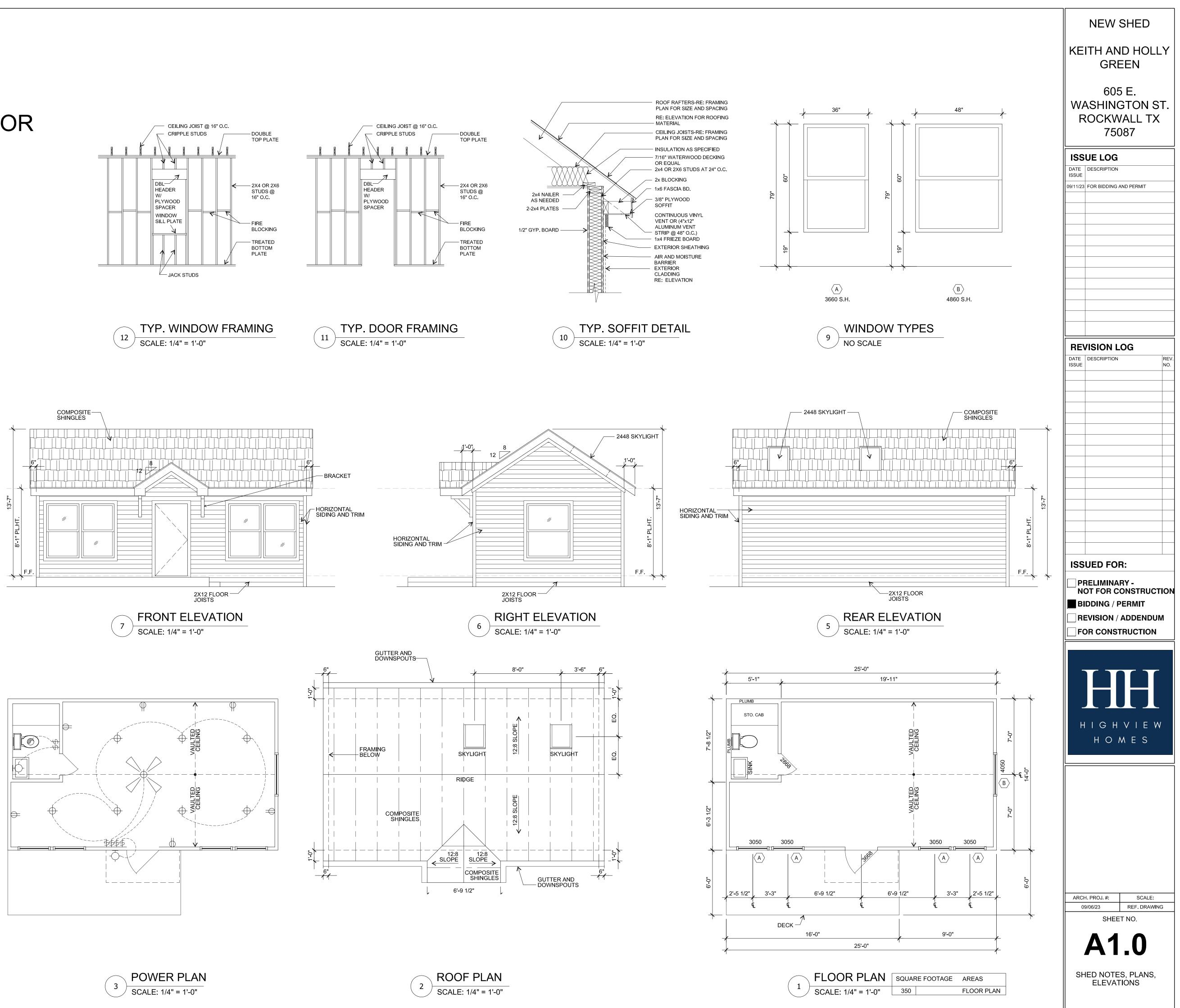


A NEW BACKYARD SHED FOR KEITH AND HOLLY GREEN

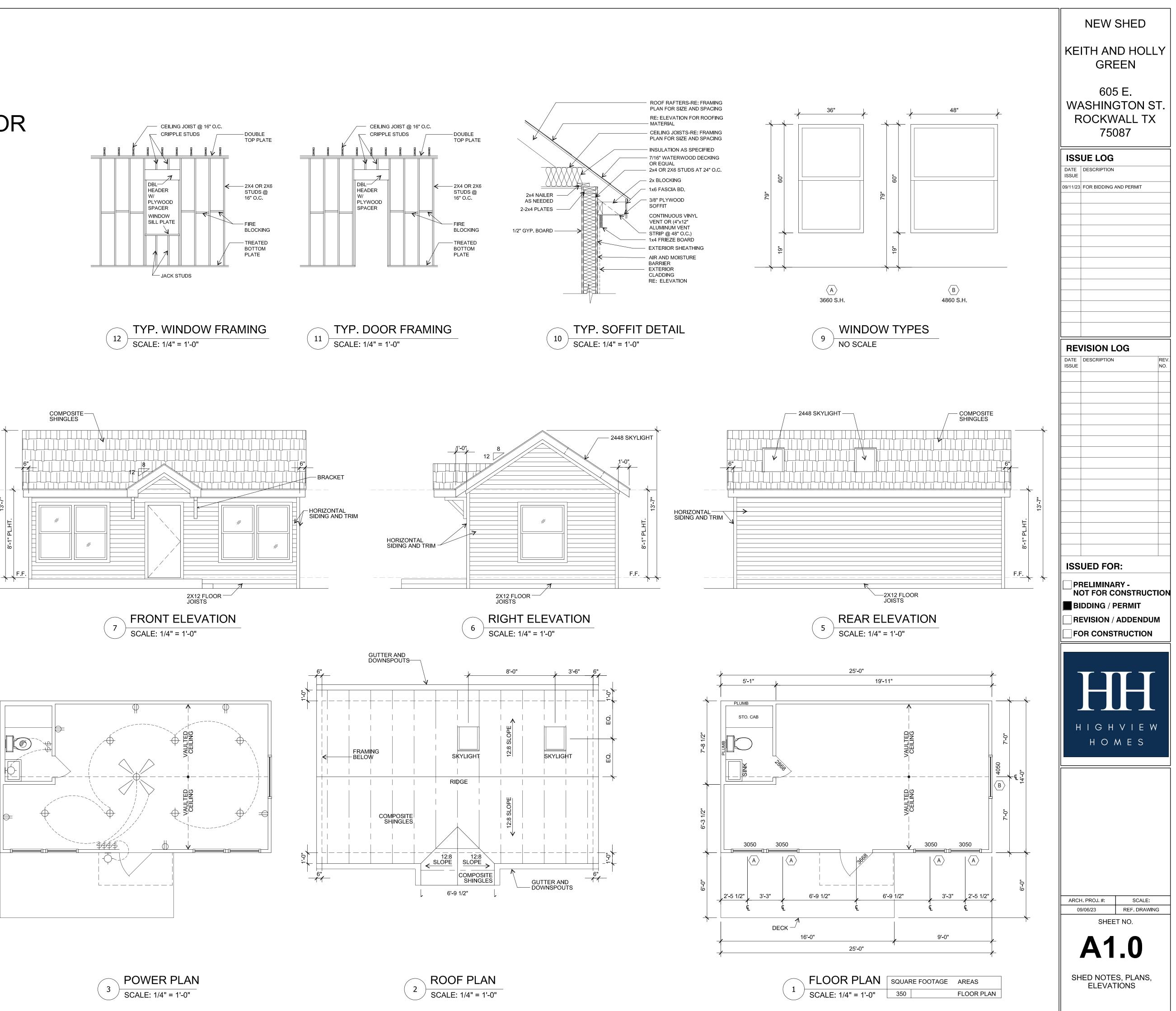
605 E. WASHINGTON ST. ROCKWALL 75087































CITY OF ROCKWALL

HISTORIC PRESERVATION ADVISORY BOARD CASE MEMO

PLANNING AND ZONING DEPARTMENT 385 S. GOLIAD STREET • ROCKWALL, TX 75087 PHONE: (972) 771-7745 • EMAIL: PLANNING@ROCKWALL.COM

TO:	Historic Preservation Advisory Board
DATE:	October 19, 2023
APPLICANT:	Keith Green
CASE NUMBER:	H2023-018; Building Permit Fee Waiver for 605 E. Washington Street

The applicant -- Keith Green -- is requesting the approval of a Building Permit Fee Waiver for the addition of a Guest Quarters/Secondary Living Unit on the subject property. On March 21, 2016, the City Council approved Resolution No. 16-08 establishing the Building Permit Fee Waiver Program to provide an incentive for the rehabilitation or restoration of historic structures and other properties in certain areas of the City. For a residential property to be eligible for the Building Permit Fee Waiver Program, the property must be located within the Old Town Rockwall (OTR) Historic District or the Southside Residential Neighborhood Overlay (SRO) District and involve a minimum investment of \$5,000.00 for a rehabilitation or restoration project. Properties classified as <u>Contributing</u> (i.e. High, Medium, or Low Contributing) shall be eligible for a full waiver of building permit fees and properties classified as <u>Non-Contributing</u> shall be eligible for a reduction in permit fees of up to 50%. The applicant has provided a scope of work and a valuation of \$20,000.00 for the construction of an accessory structure. Based on the property's designation as <u>High-Contributing</u>, the building permit fees for these projects are as follows:

PERMIT	FEE
GUEST QUARTERS/SECONDARY LIVING UNIT	\$236.25 [i.e. \$0.80/SF UP TO 225 SF + \$0.45/SF OVER 225 SF (MINIMUM FEE: \$50.00)]

Should the Historic Preservation Advisory Board (HPAB) approve the request, the total *Building Permit Fee Waiver* request would be for \$236.25. Should the Historic Preservation Advisory Board (HPAB) have any questions concerning the applicant's request, staff and the applicant will be present at the <u>October 19, 2023</u> meeting.

	BOARD City of Rock	d Zoning Department d Street	IA NC	DVISORY	<u>NO</u> CIT	<u>TE:</u> THE APPLIC Y UNTIL THE PL DIRECTOR OI DAT	SE NUMBER:		
APPLICATION: CERTIFICATE OF APP LOCAL LANDMARK E BUILDING PERMIT W SMALL MATCHING G SPECIAL DISTRICTS [SELE OLD TOWN ROCKWA PLANNED DEVELOPN SOUTHSIDE RESIDEN DOWNTOWN (DT) D	VALUATION & DE YAIVER & REDUCT RANT APPLICATIC CT APPLICABLE]: ALL HISTORIC (OTF MENT DISTRICT 50 TIAL NEIGHBORH	SIGNATION ION PROGRAM DN R) DISTRICT		CONTRIBUTING S LANDMARKED HIGH CONTRIE MEDIUM CON LOW CONTRIB NON-CONTRIE CURRENT LAND I RESIDENTIAL COMMERCIAL	D PROP BUTING ITRIBU ^T BUTING BUTING	ERTY 5 PROPERTY TING PROPER 5 PROPERTY 5 PROPERTY	ТҮ		
PROPERTY INFO		EASE PRINT]							
ADDRESS									
SUBDIVISION						LOT		BLOCK	
OWNER/APPLICA	NT/AGENT I	NFORMATION [PLEASE PRI	INT/CHECI	K THE PRIMARY COM	NTACT/	ORIGINAL SI	GNATURES ARE	E REQUIRED]	
IS THE OWNER OF THE P	ROPERTY THE PF	RIMARY CONTACT? 🗌 YES 🗌 N	O Al	PPLICANT(S) IS/ARE:	: 🗆 (TENANT 🗌 N	ON-PROFIT	RESIDENT
CHECK THIS BOX I	F OWNER AND A	APPLICANT ARE THE SAME.		OTHER, SPECIFY	Y:				
OWNER(S) NAME			A	PPLICANT(S) NAM	1E				
ADDRESS				ADDRES	SS				
PHONE				PHON	IE				
E-MAIL				E-MAI	IL				
SCOPE OF WORK	REASON F	OR EVALUATION REQU	IEST [PI	LEASE PRINT]					
CONSTRUCTION TYPE [C	HECK ONE]:	EXTERIOR ALTERATION	NEW	CONSTRUCTION		ADDITION			
				ER, SPECIFY:					
ESTIMATED COST OF CO	INSTRUCTION/DEI	MOLITION OF THE PROJECT (IF AP	PLICABLE): \$					
FOR LOCAL LANDMARK	EVALUATION & D. CONDITIONS, ST	ROVIDED BELOW OR ON A SEPAR ESIGNATION REQUESTS INDICATE ATUS, CURRENT OR PAST USE(S) PLICATION.	e any adi	DITIONAL INFORMAT	TION Y	ou may hav	E CONCERNING	G THE PROPER	RTY, HISTORY,
OWNER & APPLIC	ANT STATE	MENT [ORIGINAL SIGNATURES		ED]					
I ACKNOWLEDGE TH	AT I HAVE READ JRTHERMORE, I) THIS APPLICATION AND THA UNDERSTAND THAT IT IS NE	T ALL IN	FORMATION CONT					

OWNER'S SIGNATURE

APPLICANT'S SIGNATURE





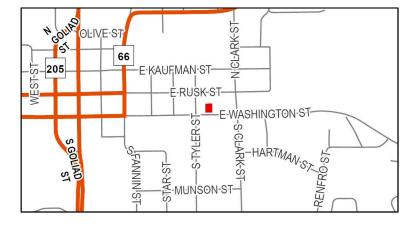
City of Rockwall Planning & Zoning Department 385 S. Goliad Street Rockwall, Texas 75087 (P): (972) 771-7745 (W): www.rockwall.com

The City of Rockwall GIS maps are continually under development and therefore subject to change without notice. While we endeavor to provide timely and accurate information, we make no guarantees. The City of Rockwall makes no warranty, express or implied, including warranties of merchantability and fitness for a particular purpose. Use of the information is the sole responsibility of the user.



City of Rockwall Planning & Zoning Department 385 S. Goliad Street The City of Rockwall GIS maps are continually under development and therefore subject to change without notice. While we endeavor to provide timely and accurate information, we make no guarantees. The City of Rockwall makes no warranty, express or implied, including warranties of Rockwall, Texas 75087 (P): (972) 771-7745 merchantability and fitness for a particular purpose. Use of the information (W): www.rockwall.com is the sole responsibility of the user. Feet N CLARK ST 210 NTYLER 280 70 140 0 35 E RUSK ST S CLARK ST S TYLER ST **E WASHINGTON ST** Legend Subject Property 200' Buffer Notified Properties

Case Number:	H2023-018
Case Name:	Building Permit Fee Waiver for a
	High-Contributing Property
Case Type:	Historic
Zoning:	Single-Family 7 (SF-7) District
Case Address:	605 E. Washington Street



Date Saved: 9/27/2023 For Questions on this Case Call: (972) 771-7746 SMILEY KAREN APRIL 605 E RUSK ROCKWALL, TX 75087

BRUCE JAMES E JR & SHERYL 602 EWASHINGTON ROCKWALL, TX 75087

> RICH LISA 202 S CLARK ST ROCKWALL, TX 75087

INTEGRITY ALL CASH HOME BUYERS LLC 603 E RUSK ROCKWALL, TX 75087

ROCKWALL COMMUNITY PLAYHOUSE 609 E RUSK ROCKWALL, TX 75087

COX GERALD GLEN AND ROSALBA CARRASCO 106 S CLARK ST ROCKWALL, TX 75087

> ROBINSON NELDA 602 E RUSK ROCKWALL, TX 75087

QUINTON BILLY & AUTUMN 601 E RUSK ST ROCKWALL, TX 75087

> RESIDENT 3435 HWY 276 ROCKWALL, TX 75087

RESIDENT 520 E WASHINGTON STREET ROCKWALL, TX 75087 DUTT JOHN RICHARD JR ETUX 505 E WASHINGTON ROCKWALL, TX 75087

> CARSON HEATHER 606 E WASHINGTON ROCKWALL, TX 75087

MUNSON PARTNERS 1 LLC 204 S CLARK ST ROCKWALL, TX 75087

> GLASS JERRY 601 E WASHINGTON ROCKWALL, TX 75087

REEVES ASHLEY ELLEN & DANIEL GARRET 609 E WASHINGTON ROCKWALL, TX 75087

> WILLIAMS JERRY LANE 608 E RUSK ROCKWALL, TX 75087

HORNER ANDREA J 604 E RUSK ROCKWALL, TX 75087

RESIDENT P.O. BOX 3061 WARMINSTER, PA 18974

RESIDENT 7340 BAKER BLVD #392 RICHLAND HILLS, TX 76118

RESIDENT 815 T L TOWNSEND STE 100 ROCKWALL, TX 75087 BIRKENBACK JOSSEPH M & OLGA M 506 E RUSK ST ROCKWALL, TX 75087

RICHARD HARRIS AND JUDY HARRIS FAMILY TRUST 211 TYLER ST ROCKWALL, TX 75087

> WALLACE DUSTIN & KATHERINE 608 WASHINGTON ROCKWALL, TX 75087

GREEN JAMES KEITH II & HOLLY NICOLE 605 E WASHINGTON ROCKWALL, TX 75087

> BETHEL TEMPLE BAPTIST 210 TYLER ST ROCKWALL, TX 75087

SMITH GREGORY P & MARILYN 610 E RUSK ROCKWALL, TX 75087

KINSEY DONALD H & TARI L 102 S CLARK ST ROCKWALL, TX 75087

> RESIDENT 210 GLENN AVENUE ROCKWALL, TX 75087

RESIDENT 301 MEADOWDALE DR ROCKWALL, TX 75087

RESIDENT 2 MANOR COURT HEATH, TX 758032 RESIDENT 102 N TYLER ST ROCKWALL, TX 758087

PUBLIC NOTICE

Property Owner and/or Resident of the City of Rockwall:

You are hereby notified that the Historic Preservation Advisory Board will consider the following application:

Case No. H2023-018: Building Permit Waiver Fee for 605 E. Washington Street

Hold a public hearing to discuss and consider a request by Keith Green for the approval of a <u>Certificate of Appropriateness (COA)</u> for an accessory building on a High Contributing Property being a 0.22-acre tract of land identified as Block 43A of the B. F. Boydston Addition, City of Rockwall, Rockwall County, Texas, zoned Single-Family 7 (SF-7) District, situated within the Old Town Rockwall (OTR) Historic District, addressed as 605 E. Washington Street, and take any action necessary.

For the purpose of considering the effects of such a request, the Historic Preservation Advisory Board will hold a public hearing on <u>Thursday, October 19, 2023 at</u> 6:00 PM. This hearing will be held in the City Council Chambers at City Hall, 385 S. Goliad Street.

As an interested property owner, you are invited to attend these meetings. If you prefer to express your thoughts in writing please return the form to:

Angelica Guevara Rockwall Planning and Zoning Dept. 385 S. Goliad Street Rockwall, TX 75087

You may also email your comments to the Planning Department at planning@rockwall.com. If you choose to email the Planning Department please include your name and address for identification purposes.

Your comments must be received by <u>Thursday, October 19, 2023 at 4:00 PM</u> to ensure they are included in the information provided to the Historic Preservation Advisory Board.

Sincerely,

Ryan Miller, AICP Director of Planning & Zoning

- - PLEASE RETURN THE BELOW FORM - -

Case No. H2023-018: Building Permit Waiver Fee for 605 E. Washington Street Please place a check mark on the appropriate line below:


I am in favor of the request for the reasons listed below.

I am opposed to the request for the reasons listed below.

Name:	
Address:	

Tex. Loc. Gov. Code, Sec. 211.006 (d) If a proposed change to a regulation or boundary is protested in accordance with this subsection, the proposed change must receive, in order to take effect, the affirmative vote of at least three-fourths of all members of the governing body. The protest must be written and signed by the owners of at least 20 percent of either: (1) the area of the lots or land covered by the proposed change; or (2) the area of the lots or land immediately adjoining the area covered by the proposed change; or (2) the area of the lots or land immediately adjoining the area covered by the proposed change and extending 200 feet from that area.

PLEASE SEE LOCATION MAP OF SUBJECT PROPERTY ON THE BACK OF THIS NOTICE



DESCRIPTION

As the contain lot, hand or pained of land situated in the B.F. BOYDSTLIN SURVEY, ABSTRACT KD. 14, Che or Rodowsh, Rodowsh County, Teoror, and being at of a track as described in 8 Subsibility Instative dend from Berket L. Hannah is Franke Mase are inform as Foricrai Nethens the Subsibility Association, dated Normality 1, 2006 and being records in Valence 4274, Pape 2100 his Real Property Records of Rechard County, Tucke, and being more patientary described as follows

BEGENNING at a 1/2" for not with relice placin can standad "K.S.C.I. RPLS 6034" pot for comer in the Mach repro-or-way like of E. Yinshington Sircel 60" R.O.W.) at the Southwest constrain said has tractained the Southwast contror of a We parce tractain to startime in a Deed to Jarry Gens and wite, Jo Kap Class, as recorded in Volume 128, Page 405 of the Real Property Records of Rectoral Control, Tama;

THENCE N. 01 deg. 25 min. \$1 eve. E. (Controlling boaring Jus) where the East line of \$260 Just access \$22. a distance of 101.25 level to a \$27 ison nod found for commen

THENCE 5. 87 dog. 41 min. 30 acc. E. a distance of 92.01 feet to a 1/2" how red for corner at two Northwest corner on a hard of fard as described in a Wasserbudged from doile A. Cowrig Mained F. Suffran and Tammic Bullions, as recorded in Vourne 1134. Page 238 of the Real Property Records of Rockwat County, Young

THENCE S. 60 dog. 07 min, 36 sec. W. slosp the West Eas of sed Suitvan tost, a distance of 101.19 feet to a 37 kDa had bund for conserts ha North Fre of E. Visshington Securit

THENCE N. 87 deg. 47 min. 92 sea. W. along said right alway are, a distance of \$5,19 feel to the POINT OF BEGINRING and postaining C.22 acres of lead.

NOTES

NO LES 1) According to F.E.M.A. Flood Insurance Rate Man. Community Panel No. 480547 0005 C dates Jane 16, 1952. This property tas in Zone X. This property dots not appear to be within a 100-year Scord plan.

2) BEARING SOURCE RECORDED DEED IN VOL. 4274, PE. 210, R.P.R.R.C.T.

3) ALL 1/2" IRS ARE CAPPED WITH YELLOW PLASTIC CLPS "RE.C.I. RPLS 5034"

SURVEYOR'S CERTEICATE

L Harold D. Feitz, III, Registared Frückenbraf Land Survey in Ita 5034, do hereby certify that the above risk of the monarity surveyed for Alegalication of the Court Mark State (Court) and the Court of the monarity surveyed to the Court of the Court of



A NEW BACKYARD SHED FOR KEITH AND HOLLY GREEN

605 E. WASHINGTON ST. ROCKWALL 75087

